# DEVELOPMENT

BETWEEN

OWNER - M/S. JOYOTU LAND DEVELOPMENT PRIVATE LIMITED


AND

DEVELOPER - M/S. USASHI REALSTATES PVT. LTD.

# DRAFTED BY :

Mr. Kalipada Charan, Advocate,

1171, Purba Sinthee Road (Fakir Ghosh Place),
Sagarika Apartment, Flat No. 2, Dum Dum, Kolkata – 700 030.



পশ্চিমবঙ্গ पश्चिम बंगाल WEST BENGAL

Y 902892

ŧ

g



Aligore, South 21 Pargarius

# DEVELOPMENT AGREEMENT

- Date: 15th day of Merch , 2018.
- 2. Place Kolkata.

A. PARTIES:

PARTITION OF THE PARTIT

- M/S. JOYOTU LAND DEVELOPMENT PRIVATE LIMITED (having Pan AABCJ4072D), a company incorporated under the Companies Act, 1956 having its registered office at Premises No. 35/1, Panchanantola Lane, Post Office Behala, Police Station Parnasrer (formerly Behala), Kolkata 700 034, District South 24 Parganas, being represented by its Director namely SRI ALOK BURMAN (having Pan AEFPB3121G), son of Late Kalipada Burman, by faith Hindu, by nationality Indian, by occupation Business, resident at Premises No. 21/2D, Monohorpukur Road, Post Office Sarat Bose Road, Police Station Lake, Kolkata 700 029, District South 24 Parganas.
- 3.2 SRI NANDA GOPAL ADHIKARI (having Pan AXHPA5455H), son of Sri Nabadip Adhikari, by faith Hindu, by nationality Indian, by occupation Business, resident at Premises No 71/1, Sahapur Main Road, Post Office & Police Station Behala, Kolkata 700 038, District South 24 Parganas.
- 3.3 SRI HEMANTA NANDI [having Pan AFJPN2343F], son of Late Bhudev Nandi, by faith Hindu, by nationality Indian, by occupation Business, resident at Premises No. 35/!, Panchanantala Lane, Post Office & Police Station Behala, Kolkata 700 038, District South 24 Parganas.
- 3.4 SMT. SIKHA BERA (having Pan BFPPB7731C), daughter of Late Bechuram Bera, by faith Hindu, by nationality Indian, by occupation Housewife, resident at Village Katakhali, Post Office Fatehpur, Police Station Falta, District South 24 Parganas, Pin 743 503.

Parties numbered 3.1, 3.2, 3.3 and 3.4 for the sake of brevity are hereinafter called, referred to and identified as the "OWNERS" (which term or expression shall unless otherwise excluded by or repugnant to the subject or context be deemed to mean and include their respective successors in-office. legal heirs, executors, administrators, representatives and assigns) of the ONE PART

#### A N D

M/S. USASHI REALSTATES PVT. LTD. (having Pan AAFCD0790C). a Company incorporated under the Companies Act. 1956, having its office at Premises No. 594/1, Dakshindari Road. "Bima Abasan" Flat No. E2/1, First Floor, Post Office - Sreebhumi, Police Station - Lake Town, Kolkata - 700 048; District - North 24 Parganas, being represented by its Director namely SRI SOUMEN MANA (having Pan CKAPM8296A), son of Sri Tapan Mana, by faith - Hindu, by nationality - Indian, by occupation - Service, residing at Village - Talberia Chunghuni Patna, Post Office - Lowada, Police Station - Debra, District - Paschim Medinipur, Pin - 721 136, hereinafter culled and referred to as the "DEVELOPER" (which term or expression shall unless otherwise excluded by or repugnant to the subject or context be deemed to

mean and include its successors-in-office and assigns) of the OTHER

In these presents for the sake of brevity. The Owners and the Developer are individually called, referred to and identified as Party and collectively as Parties.

# NOW THIS AGREEMENT WITNESSES, RECORDS, GOVERNS AND BINDS THE PARTIES AS FOLLOWS:

- 9. Subject Matter of Agreement:
- 4.1. Development: Development and commercial exploitation of ALL THAT piece or parcel of the plots of bastu and sali land containing by estimation a total area of 307.90 Decimals be the same a little more or less including all easement rights and appurtenances thereto lying situate at Mouza - Amgachia, il L. No. 93, R. S. No. 326, Pouzi Nos. 85, 87 & 94, Pargana - Magura, comprised in R. S. & L. R. Dag Nos. 659 (bastu land measuring an area of 26,40 Decimals for commercial use), 665 (bastu land measuring an area of 45 Decimals for commercial use and sali land measuring an area of 87:50 Decimals), 664 (bastu land measuring an area of 45 Decimals for commercial usel, 660 (bastu land measuring an area of 09 Decimals and sali land measuring an area of 11 Decimals), 667 (bastin land measuring an area of 24 Decimals), 668 (bastu land measuring an area of 24 Decimals] & 670 [bastu land measuring an area of 36 Decimals] appertaining to R. S. Khatian Nos. 442, 1071, 295, 297, 378, 1070 & 1009 corresponding to L. R. Khatian Nos. 9378, 11056, 10670 & 10664 under the Police Station of Bishnupur within the limits of Amgachia Gram Panchayet in the District of South 24 Parganas particularly mentioned and described in the First Schedule Part - II hereunder written and hereinafter called and referred to as the "ENTIRE PROPERTY" by construction of a Housing Complex by two Phases being Phase - I and Paise - II particularly mentioned and described in the First Schedule Part - HI & Part - IV hereunder written being the part or portions of the Mother Land mentioned hereunder below
- 5. Backgrounds, Representations and Warranties:
- 5.1. Owners' Representations: The Owners jointly have represented and warranted to the Developer as follows:
- 5.1.1. Ownership:

# (RECITALS OF LAND OF OWNER NO. 3.1) :-

(1) By virtue of a Deed of Kobala dated 10° day of March, 1970 duly registered in the office of the Sub-Registrar at Bishnupur in Book No 1, Being No 1826 for the year 1970, one Manubaddin Molla indefeasibly sold, transferred, conveyed, assigned and assured for the consideration therein mentioned ALL THAT piece or parcel of a plot of Rayati Sthitiban Swattiya sali land containing by estimation an area of 16.50 Decimals be the same a little more or less out of 84 Decimals out of

01.26 Acres including all easement rights and appurtenances thereto lying situate at Mouza - Amgachia, J. L. No. 93, R. S. No. 326. Touzi Nos. 85, 87 & 94, Pargana - Magura, comprised in R. S. Dag No. 659 appertaining to R. S. Khatian No. 442 under the Police Station of Bishrupur within the limits of Amgachia Gram Panchayet in the then District of 24 Parganas at present South 24 Parganas particularly mentioned and described in the Schedule thereunder written unto and in layour of Rousan Ali Mondal, son of Late Mantez Ali Mondal of Village - Amgachia, Police Station - Bishrupur, District - 24 Parganas free from all encumbrances whatsoever.

- By virtue of a Deed of Kobala dated 15th day of February, 1978 (2) corresponding to 3rd Falgun, 1384 B.S. duly registered in the office of the Sub-Registrar at Bishnupur in Book No. 1, Volume No. 15, Pages 295 to 297, Being No. 923 for the year 1978, the said Rousan Ali Mondal indefeasibly sold, transferred, conveyed, assigned and assured for the consideration therein mentioned ALL THAT piece or parcel of the said plot of sali land containing by estimation an area of 16.50 Decimals be the same a little more or less including all casement rights and appurtenances Thereto lying situate at Mouza - Amgachia, J. L. No. 93, R. S. No. 326, Four Nos 85, 87 & 94, Pargana - Magura, comprised in R. S. Dag No. 559 apperfaming to R. S. Khatian No. 442 under the Police Station of Bishmupur within the limits of Amgachia Gram Panchayet in the then District of 24 Parganas at present South 24 Parganas particularly mentioned and described in the Schedule thereunder written unto and in favour of Belat All Sardar, son of Late Yar Ali Sardar of Village - Amgachia, Police Station - Bishnupur, District - 24 Parganas free from all encumbrances whatsoever\_
- By virtue of a Deed of Kobala dated 9th day of November, 1970 duly (3)registered in the office of the Sub-Registrar at Bishnupur in Book No. I. Being No. 9590 for the year 1970, one Sk. Manituddin, son of Late Sk. Mochraddin of Amgachia indefeasibly sold, transferred, conveyed, assigned and assured for the consideration therein mentioned ALL THAT piece or parcel of a plot of sali land containing by estimation an area of 10 Decimals be the same a little more or less out at 84 Decimals. out of 01.26 Acres including all easement rights and appurtenances thereto lying situate at Mouza - Amgachia, J. L. No. 93, R. S. No. 326, Touzi Nos. 85, 87 & 94, Pargana - Magura, comprised in R. S. Dag No. 650 appertaining to R S. Khatian No. 442 under the Police Station of Bishmupur within the limits of Amgachia Gram Panchayet in the then District of 24 Parganas at present South 24 Parganas particularly mentioned and described in the Schedule thereunder written unto and in favour of the said Rousan Ali Mondal free from all encumbrances whatsoever.
- 14) By virtue of a Beed of Kobala dated 20<sup>th</sup> day of September, 1966 duly registered in the office of the Sub-Registrar at Bishmupur in Book No. 1. Being No. 10938 for the year 1966, the said Sk. Manifuddin indefeasibly sold, transferred conveyed, assigned and assured for the consideration therein mentioned ALL THAT piece or parcel of a plot of sail land containing by estimation an area of 08.50 Decimals be the same a

little more or less but of 84 Decimals out of 61.26 Acres including all casement rights and appurtenances thereto lying situate at Mouza Amgachia, J. L. No. 93, R. S. No. 326, Touzi Nos. 85, 87 & 94, Pargama - Magura, comprised in R. S. Dag No. 659 appertaining to R. S. Khatian No. 442 under the Police Station of Bishnupur within the limits of Amgachia Gram Panchayet in the then District of 24 Parganas at present South 24 Parganas particularly mentioned and described in the Schedule thereunder written unto and in favour of Sri Upendra Nath Naskar, son of Late Taraknath Naskar of Village - Krishnarampur, Police Station - Bishnupur, District - 24 Parganas free from all encumbrances whatsoever.

- (5) By virtue of the said purchase the said Rousan Ali Mondal and Sri Upendra Nath Naskar became the absolute owners of ALL THAT piece or parcel of the said plots of sali land containing by estimation a total area of 18.50 Decimals be the same a little more or less including all easement rights and appurtenances thereto lying situate at Mouza Amgachia, J. L. No. 93, R. S. No. 326, Touzi Nos. 85, 87 & 94, Pargana Magura, comprised in R. S. Dag No. 659 appertaining to R. S. Khatian No. 442 under the Police Station of Bishnupur within the limits of Amgachia Gram Panchayet in the then District of 24 Parganas at present South 24 Parganas free from all engambrances whatsoever.
- Thereafter by virtue of a Deed of Kobala dated 30th day of September. (6) 1980 corresponding to 13m Ashwin, 1387 B.S. duly registered in the office of the Sub-Registrar at Bishmupur in Book No. 1. Volume No. 71, Pages 97 to 99, Being No. 6197 for the year 1980, the said Rousan All. Mondal and Sri Upendra Nail Naskar indefeasibly sold transferred, conveyed, assigned and assured for the consideration therein mentioned ALL THAT piece or parcel of the said plot of sali land containing by estimation an area of 18.50 Decimals he the same a little more or less including all easement rights and appurtenances thereto lying situate at Monza - Amgachia, J. L. No. 93, R. S. No. 326, Touzi Nos. 85, 87 & 94, Pargana - Magura, comprised in R. S. Dag No. 659 appertaining to R. S. Khatian No. 442 under the Police Station of Bishnupur within the limits of Amgachia Gram Panchayet in the then District of 24 Parganas at present South 24 Parganas particularly mentioned and described in the Schedule thereunder written unto and unlayour of the said Belat Ali Sardar free from all encumbrances whatsoever
- (7) One Sk Mokraddin was the absolute and recorded owner of ALL THAT piece or parcel of a plut of salt land containing by estimation an area of 13.50 Decimals be the same a little more or less out of 84 Decimals out of 01.26 Acres including all easement rights and appurtenances thereto lying situate at Mouza Amgachia, J. L. No. 93, R. S. No. 326, Touzi Nos. 85, 87 & 94, Pargana Magura, comprised in R. S. Dag No. 659 appertaining to R. S. Khatian No. 442 under the Police Station of Bishrupur within the limits of Amgachia Gram Panchayet in the then District of 24 Parganas at present South 24 Parganas free from all cucumbrances whatsoever.

- (8) While remained in absolute possession and enjoyment thereof the said Sk. Mokraddin died intestate leaving behind him his surviving two sons, namely Sk. Nuruddin and Sk. Maniruddin as his only legal heirs and successors and accordingly upon the demise of the said Sk. Mokraddin the said land left by him devolved upon his said legal heirs and successors to the extent of undivided equal share each in accordance with the Muslim Law of Inheritance and/or Paraz.
- Subsequently by virtue of two Deeds of Kobala dated 17th day of (9)December, 1959 duly registered in the office of the Sub-Registrar at Bishnupur in Book No. 1, Being Nos. 1058 & 1056 for the year 1959. the said Sk. Nuruddin and Sk. Maniruddin indefeasibly sold, transferred, conveyed, assigned and assured for the consideration therein mentioned ALL THAT piece or parcel of the said plot of sale land containing by estimation an area of 13.50 Decimals be the same a little more or less including all easement rights and appurtenances thereto lying situate at Mouza - Amgachia, J. I. No. 93, R. S. No. 326, Touzi Nos. 85, 87 & 94, Pargana - Magura, comprised in R. S. Dag No. 659 appertaining to R. S. Khatian No. 442 under the Police Station of Bishnupur within the limits of Amgachia Gram Panchayet in the then District of 24 Parganas at present South 24 Pargamas particularly mentioned and described in the Schedule thereunder written unto and in favour of Gazi Taiyeh Ali of Amgachia freefrom all encumbrances whatsoever
- By virtue of a Deed of Kobala dated 15th day of July, 1987 duly (1D) registered in the office of the Sub-Registrar at Bishnupur in Book No. I, Volume No. 51, Pages 201 to 208, Being No. 3503 for the year 1987, the said Gazı Taiyeb Ali indefeasibly sold, transferred, conveyed, assigned and assured for the consideration therein mentioned ALL THAT piece or parcel of the said plot of sall land containing by estimation an area of 13.50 Decimals be the same a little more or less including all easement rights and appurtenances thereto lying situate at Mouza - Amgachia, J. L. No. 93, R. S. No. 326, Touzi Nos. 85, 87 & 94, Pargana - Magura, comprised in R. S. Dag No. 659 appertaining to R. S. Kharian No. 142 under the Police Station of Bishnupur within the limits of Amgaclua Gram Panchayet in the District of South 24 Parganas particularly menhoned and described in the Schedule thereunder written unto and in layour of Gazi Ralik Uddın, soo of Late Gazi Angur Ali of Village - Amgachia, Police Station - Bishnupur, District - South 24 Parganas free from all encumbrances whatsoever,
- (11) Thereafter by virtue of a Deed of Kobala dated 23rd day of August, 1993 corresponding to 6 m Bhadra, 1400 B S. duly registered in the office of the Sub-Registrar at Bishmipur in Book No. 1. Volume No. 51, Pages 253 to 258, Being No. 5300 for the year 1993, the said Gazi Rafik Uddin indefeasibly sold, transferred, conveyed, assigned and assured for the consideration therein monitioned ALL THAT piece or panel of the said plot of salt land containing by estimation are area of 13.50 Decimals be the saine a little more or less including all easement rights and appurishances thereto lying situate at Mouza Amgachia, J. L. No. 93, R. S.

No. 326, Touzi Nos. 85, 87 & 94, Pargana - Magura, comprised in R. S. Dag No. 659 appertaining to R. S. Khatian No. 442 under the Police Station of Bishnupur within the limits of Amgachia Gram Panchayet in the District of South 24 Parganes particularly mentioned and described in the Schedule thereunder written unto and in favour of the said Belat Ali Sardar free from all encumbrances whatsoever.

- (12) By virtue of the said three separate Deeds the said Belat Ali Sardar thus became the absolute owner of ALL THAT piece or parcel of the said plots of sali land containing by estimation a total area of 48.50 Decimals be the same a little more or less including all easement rights and appurtenances thereto lying situate at Mouza Amgachia, J. L. No. 93, R. S. No. 326, Touzi Nos. 85, 87 & 94, Pargana Magura, comprised in R. S. Dag No. 659 appertaining to R. S. Khatian No. 442 under the Police Station of Bishnupur within the limits of Amgachia Gram Panchayet in the District of South 24 Parganas free from all encumbrances whatsoever and thereafter the said Belat Ali Sardar mutated his name in respect thereof the said land in the record of rights of the concerned B.L. & L.R. Office under L. R. Khatian No. 1825 upon payment of relevant khajanas thereof to the said concerned authority.
- (13) The said Belat Ali Sardar died mrestate leaving behind him his surviving wife namely Rupjan Bibi, three sons namely Kurpal Ali Sardar, Sukur Ali Sardar & Rajbali Sardar and two daughters namely Anowara Bibi & Maliya Bibi as his only legal heirs and successors and accordingly upon the demise of the said Belat Ali Sardar the said land tell by him devolved upon his said legal heirs and successors to the extent of undivided respective share each in accordance with the Muslim Law of Inheritance and/or Faraz.
- Subsequently by virtue of a Deed of Kobala dated 4th day of November, (14)2003 corresponding to 17th Kartick, 1410 B.S. duly registered in the office of the Additional District Sub Registrar at Bishnupur in Book No. I, Volume No. 22, Pages 207 to 216, Being No. 1159 for the year 2006, the said Rupjan Bibi, Kurpal Ali Sardar, Sukur Ali Sardar, Rajball Sardar, Anowara Bibi and Maliya Bibi indefeasibly sold, transferred. conveyed, assigned and assured for the consideration therein menuoned ALL THAT piece or parcel of the said plot of said land containing by estimation an area of 48.50 Decimals be the same a little more or less including all casement rights and appurtenances thereto lying situate at Mouza - Amgachia, J. L. No. 93, R. S. No. 326, Touzi Nos. 85, 87 & 94. Pargana - Magnira, comprised in R. S. & L. R. Dag No. 659 apportaining to R. S. Khatian No. 442 corresponding to L. R. Khatian No. 1825 under the Police Station of Bishnupur within the limits of Amgachia Gram Panchayet in the District of South 24 Parganas particularly mentioned and described in the Schedule thereunder written unto and in favour of the Owner No. 3.1 herein namely M/s. Joyotu Land Development Private Limited free from all encumbrances whatsoever.

- After purchase of the said plot of land containing by estimation an area of 48.50 Decimals the said M/s. Joyotu Land Development Private Limited mutated its name in respect thereof in the record of rights of the concerned B.L. & L.R. Office under L. R. Khatian No. 9378 and also in the in records of the Amgachia Gram Panchayet upon payment of relevant taxes and khajanus thereof to the said concerned authorities and further the concerned Sub-Divisional Land & Land Reforms Officer, South 24 Parganas converted the nature of a portion measuring an area of 26.40 Decimals from "Sali" land into "Bastu" land for commercial use out of the said total purchased land measuring an area of 48.50 Decimals vide Memo No. 6/P/6/1124/SDL & LRO, Sadar Alipore dated 16.10:2015.
- Thus the Owner No. 3.1 herein namely the said M/s. Joyetu Land Development Private Limited became the absolute owner of ALL THAT piece or parcel of the said plot of land containing by estimation an area of 48.50 Decimals be the same a little more or less out of which measuring an area of 26.40 Decimals recorded as Bastu for commercial use and the balance area of land measuring an area of 22.10 Decimals recorded as sali including all easement rights and appurtenances thereto lying situate at Mouza Amgachia, J. I. No 93, R. S. No. 326. Touzi Nos. 85, 87 & 94, Pargana Magura, comprised in R. S. & L. R. Dag No. 659 appertaining to R. S. Khatian No. 442 corresponding to L. R. Khatian No. 9378 under the Police Station of Bishnupur within the limits of Amgachia Gram Panchayet in the District of South 24 Parganas free from all encumbrances whatsoever.
- (17) The said Owner No. 3.1 herein namely the said M/s. Joyotu Land. Development Private Limited submitted a building Plan to the concerned authorities for construction of a (G+IV) storied building to be constructed on and upon the said bastu land measuring an area of 26.40 Decimals and accordingly the concerned authorities duly sanctioned the said building Plan vide No. 460/590/KMDA dated 05.05.17 for construction of the said (G+IV) storied ownership building thereon the said bastu land
- (1.8) One Angur Ali was the absolute owner of ALL THAT piece or parcel of a plot of sali land containing by estimation an area of 84 becimals be the same a little more or less out of 05 Acres 35 Decimals including all easement rights and appurtenances thereto lying situate at Mouza Amgachia, J. L. No. 93, R. S. No. 326, Touzi Nos. 85, 87 & 94, Pargana Magura, comprised in C. S. Dag No. 660 appertaining to C. S. Khatian No. 488 under the Police Station of Bishnupur within the limits of Amgachia Gram Panchayet in the then District of 24 Parganas at present South 24 Parganas free from all encumbrances whatsoever.
- (19) By virtue of a Deed of Robala dated 11th day of July. 1952 duly registered in the office of the Sub Registrar at Bishnupur in Book No. 1, Being No. 3005 for the year 1952, the said Ajgar Ah indefeasibly sold, transferred, conveyed, assigned and assured for the consideration therein mentioned ALL THAT piece or parcel of the said plot of salt land containing by estimation an area of 84 Decimals be the

thereto lying situate at Mouza - Amgachia, J. L. No. 93, R. S. No. 326, Touzi Nos. 85, 87 & 94, Pargana - Magura, comprised in C. S. Dag No. 660 appertaining to C. S. Khatian No. 488 under the Police Station of Bishnupur within the limits of Amgachia Gram Panchayer in the then District of 24 Parganas at present South 24 Parganas particularly mentioned and described in the Schedule thereunder written unto and in favour of Gazi Taiyeb Ali and Gazi Shaho Alam free from all encumbrances whatsoever and thereafter the said Gazi Taiyeb Ali mutated his name in the Revisional Settlement in respect of the land measuring an area of 42 Decimals out of 84 Decimals under R, S. Khatian No. 1909 upon payment of relevant kliajanas thereof to the said concerned authority.

- By virtue of a Deed of Robata dated 214 day of January, 1985 (20)corresponding to 7th Magh, 1391 B.S. duly registered in the office of the Sub-Registrar at Bishnupur in Book No. I. Volume No. 5, Pages 297 to 302, Being No. 440 for the year 1985, the said Gazi Taiyeb Ali indeleasibly sold, transferred, conveyed, assigned and assured for the consideration therein mentioned ALL THAT piece or parcel of a plot of sali land containing by estimation un area of 33 Decimals be the same a little more or less out of the said land measuring an area of 42 Decimals including all easiment rights and appurtenances thereto lying situate at Mouza - Amgachia, J. L. No. 93, R. S. No. 326, Toura Nos. 85, 87 & 94, Pargana - Magura, comprised in C. S. Khanan No. 488 corresponding to R. S. Day No. 660 appertaining to R. S. Khatian No. 1009 under the Police Station of Bishmupur within the limits of Amgachia Gram Panchayet in the District of South 24 Farganas particularly mentioned and described in the Schedule thereunder written unto and in layour of Gazi Samsuddin, son of Abdus Sattar of Village - Amgachia, Police Station - Bishmupur free from all encumbrances whatsoever and thereafter the said Gazi Samsuddin mutated ins name in respect thereof the said land in the record of rights of the concerned B.L. & L.R. Office under L. R. Khatian No. 1257 upon payment of relevant khajanas thereof to the said concerned authority
- Therafter by virtue of a Deed of Kobala dated 2nd day of January, 2004 (21)corresponding to 17th Pougle, 1410 B.S duty registered in the office of the Additional District Sub Registrar at Bishnupur in Book No I. Volume No. 14. Pages 365 to 370, Being No. 725 for the year 2005. the said Gazi Samsuddin indeleasibly sold, transferred, conveyed, assigned and assured for the consideration therein mentioned ALL THAT piece or parcel of the said plot of sali land containing by estimation an area of 33 Decimals be the same a little more or less including all easement rights and appurtenances thereto lying smalle at Mouza - Amgachia, J. L. No. 93, R. S. No. 326, Touzz Nos. 85, 87 & 94 Pargena - Magura, comprised in R. S. & L. R. Dag No. 660 appertaining to R. S. Khatian No. 1009 corresponding to L. R. Khatian No. 1257 under the Police Station of Bishmupur within the limits of Amgachia Gram Panchayet in the District of South 24 Pargenas particularly mentioned and described in the Schedule thereunder written unto and in layour of the Owner No. 3.1 herein namely the said M/s. Joyotu Land Development Private

- Limited free from all encumbrances whatsoever and thereafter the said.

  M/s. Joyota Land Development Private Limited mutated its name in respect thereof the said land in the record of rights of the concerned B.L. & L.R. Office under L. R. Khatian No. 9378 upon payment of relevant khajanas thereof to the said concerned authority.
- herein namely the said two separate Deeds of Kobala thus the Owner No. 3.1 herein namely the said M/s. Joyotu Land Development Private Limited became the absolute owner and seized and possessed of and/or otherwise well and sufficiently entitled to ALL THAT piece or parcel of the said plots of bastu and sali land containing by estimation a total area of 81.50 Decimals be the same a little more or less including all easement rights and appurtenances thereto lying situate at Mouza Amgachia, J. L. No. 93, R. S. No. 326, Touzi Nos. 85, 87 & 94, Pargana Magura, comprised in R. S. & L. R. Dag Nos. 659 (bastu land measuring an area of 26.40 Decimals for commercial use and sali land measuring an area of 22.10 Decimals) & 660 (sali land measuring an area of 33 Decimals) appertaining to R. S. Khatian Nos. 442 & 1009 corresponding to L. R. Khatian No. 9378 under the Police Station of Bishnupur within the limits of Amgachia Gram Panchayet in the District of South 24 Parganas free from all encumbrances whatsoever.

### [RECITALS OF LAND OF OWNER NO. 3.2] :-

- (1) One Upendranath Naskar was the absolute and recorded owner of ALL THAT piece or parcel of a plot of sali land containing by estimation an area of 45.50 Decimals by the same a little more or less out of 91. Decimals including all easement rights and appurtenances thereto lying situate at Mouza Amgachia, J. L. Nu 93, R. S. No. 326, Touzi Nos. 85, 87 & 94, Pargana Magura, comprised in R. S. Dag No. 565 appertaining to R. S. Khatian No. 1071 under the Police Station of Bishnupur within the limits of Amgachia Gram Panchayet in the then District of 24 Parganas at present South 24 Parganas free from all encumbrances whatsoever.
- By virtue of a Deed of Kobala dated 9th day of April, 1976 duly registered in the office of the Sub-Registrar at Bishmipur in Book No. 1, Being No. 3416 for the year 1976, the said Upendranath Naskar indefeasibly sold, transferred, conveyed, assigned and assured for the consideration therein mentioned ALL THAT piece or parcel of the said plot of sali land containing by estimation an area of 45.50 Decimals be the same a little more or less including all casement rights and appurtenances, thereto lying substeat Mouza Amgachia, J. L. No. 93, R. S. No. 326, Touzi Nos. 85, 87 & 94, Pargana Magura, comprised in R. S. Dag No. 665, appertaining to R. S. Khatian No. 1071 under the Police Station of Bishnupur within the limits of Amgachia Gram Panchayet in the then District of 24 Parganas at present South 24 Parganas particularly mentioned and described in the Schedule thereunder written unto and in favour of Aasura Khatiin Bibi free from all encumbrances whatsoever.

П

- By virtue of a Deed of Gift duly registered in the office of the Sub-Registrar at Bishnupur in Book No. I. Volume No. 70, Pages 185 to 187, Being No. 6434 for the year 1980, the said Aasura Khatun Bibi in consideration natural love and affection transferred, conveyed, assigned and assured All THAT piece or parcel of the said plot of sall land containing by estimation an area of 45.50 Decimals be the same a little more or less including all casement rights and appurtenances thereto lying situate at Mouza Amgachia, J. L. No. 93, R. S. No. 326, Touzi Nos. 85, 87 & 94, Pargana Magura, comprised in R. S. Dag No. 665 appertaining to R. S. Khatian No. 1071 under the Police Station of Bishnupur within the limits of Amgachia Gram Panchayet in the then District of 24 Parganas at present South 24 Parganas particularly mentioned and described in the Schedule thereunder written into and in favour of Akbar Ali Gazi free from all encumbrances whatsoever.
- By vulue of a Deed of Kobala dated 5th day of January, 1993 duly 41 registered in the office of the Sub-Registrar at Bishnupur in Book No. I, Volume No. 4, Pages 63 to 66, Being No. 51 for the year 1993, the said Akbar Ali Gazi indefeasibly sold, transferred, conveyed, assigned and assured for the consideration therein mentioned ALL THAT piece or parcel of the said plot of sali land containing by estimation an area of 45.50 Decimals be the same a little more or less including all easement rights and appurtenances thereto lying situate at Mouza - Amgachia, J. L. No. 93, R. S. No. 326, Touzi Nos. 85, 87 & 94, Pargana - Magura, comprised in R. S. Dag No. 665 appentaining to R. S. Khatian No. 1071 under the Police Station of Bishnupur within the limits of Amgachia Gram Panchayet in the District of South 24 Pargenas particularly menboned and described in the Schedule thereunder written untu and m favour of Gazi Rasiyat Ali free from all encumbrances whatsoever and thereafter the said Gazi Rasiyat Ali mutated his name in respect thereof the said land measuring an area of 45.50 Decimals in the record of rights of the concerned B.L. & L.R. Office under L. R. Khatian No. F-1628 comprised in R. S. & L. R. Dag No. 665 upon payment of relevant khajanas thereof to the said concerned anthority.
- Thereafter by virtue of a Deed of Kobala dated 22ml day of March, 2013 (5) duly registered in the office of the Additional District Sub-Registrar at Bishnupur in Book No I, Volume No. 5, Pages 1114 to 1127, Being No. 1924 for the year 2013, the said Cazi Rasiyat Ali indeleasibly sold; transferred, conveyed, assigned and assured for the consideration therein mentioned ALL THAT piece or parcel of the said plot of sall land containing by estimation an area of 45.50 Decimals be the same a little more or less including all easement rights and apportenances thereto lying sunate at Mouza - Amgachia, J. L. No. 93, R. S. No. 326, Touzi Nos. 85, 87 & 94. Pargana - Magura, comprised in R. S. & L. R. Dag No. 565 appertaming to R. S. Khatian No. 1071 corresponding to L. R. Khatian No. P-1628 under the Police Station of Bishmupur within the limits of Amgachia Gram Panchayet in the District of South 24 Parganas particularly mentioned and described in the Solvedule thereunder written alongwith other tanded properties unto and in favour of Sri Arjun Mondal, son of Late Mohan Mondal of Village - Chakrajumolla, Post Office - Pailan, Police Station -

Bishnupur, Kolkala - 700 104, District - South 24 Parganas free from all encumbrances whatsoever.

- By virtue of a Deed of Kobala dated 22nd day of December, 2015 (6) corresponding to 6th Poush, 1422 B.S. duly registered in the office of the District Sub-Registrar - IV, South 24 Parganas in Book No. I. Volume No. 1604-2015, Pages 119665 to 119683. Being No. 160408705 for the year 2015, the said Sri Arjun Mondal indefeasibly assured for transferred, conveyed, assigned and consideration therein mentioned ALL THAT piece or parcel of the said plot of sail land containing by estunation an area of 45.50 Decimals be the same a little more or less including all easement rights and appurtenances thereto lying situate at Mouza - Amgachia, J. L. No. 93, R. S. No. 326, Touza Nos. 85, 87 & 94. Pargana - Magura, comprised in R. S. & L. R. Dag No. 565 appertuning to R. S. Khatian No. 1071 corresponding to L. R. Khatian No. P-1628 under the Police Station of Bishnupur within the limits of Amgachia Grain Panchayet in the District of South 24 Parganas particularly mentioned and described in the Schedole thereunder written and morn clearly delineated with Red border line in the sketch Map or Plan annexed thereto unto and in favour of the Owner No. 3.2 herein namely Sri Nanda Gopal Adhikari free from all encumbrances whatsoever
- One Upendranath Naskar was the absolute and recorded owner of ALL THAT piece or parcel of a plot of sati land containing by estimation an area of 42 Decimals be the same a little more or less out of UL33 Acres out of 01.45 Acres including all ensement rights and appurtenances thereto lying situate at Mouza Amgachia, J. L. No. 93, R. S. No. 326; Touzi Nos. 85, 87 8, 94, Pargana Magura, composed in R. S. Dag No. 665 appertaining to R. S. Khatian No. 1071 under the Police Station of Bishnupur within the limits of Amgachia Gram Panchayet in the then District of 24 Parganas at present South 24 Parganas free from all encumbrances whatsoever
- By virtue of a Deed of Kobala dated 9th day of April, 1976 duly (8) registered in the office of the Sub-Registrar at Bishnupur in Book No. Volume No. 26, Pages 276 to 278, Being No. 3417 for the year 1976. Upendranath Naskar indefensibly SOL tire said conveyed, assigned and assured for the consideration therein mentioned ALL THAT piece or parcel of the said plot of sali land confaining by estimation an area of 42 Decimals be the same a little more or less including all easement rights and appurtenances thereto lying situate at Mouza Amgachia, J. L. No. 93, R. S. No. 326, Touza Nos. 85, 87 & 94, Pargania Magura, comprised in R. S. Dag No. 565 appertaining to R. S. Khatian No. 1071 under the Police Station of Bishnupur within the limits of Amgachia Gram Panchayet in the then District of 24 Parganas at present. South 24 Pargenas particularly menuoned and described in the Schedule \_ thereunder written unto and in favour of Jumman Ali Gazi of Village -Amgachia free from all encumbrances whatsoever

- By virtue of a Deed of Kobala dated 9th day of April, 1976 duly 191 registered in the office of the Sub-Registrar at Bishnupur in Book No. I, Being No. 3418 for the year 1976, the said Jumman Ali Gazi indefeasibly sold, transferred, conveyed, assigned and assured for the consideration therein mentioned ALL THAT piece or parcel of the said plot of sali land containing by estimation an area of 42 Decimals be the same a little more or less including all easement rights and appurtenances thereto lying situate at Mouza - Amgachia, J. L. No. 93, R. S. No. 326, Touzi Nos. 85, 87 & 94, Pargana - Magura, comprised in R. S. Dag No. 665 appertaining to R. S. Khatian No. 1071 under the Police Station of Bishmupur within the limits of Amgachia Gram Panchayet in the then District of 24 Parganas at present South 24 Parganas particularly mentioned and described in the Schedule thereunder written unto and in favour of Islam Jamadar, son of Late Fakir Mohammad Jamadar of Village -Amgachia, Police Station - Bishmupur, District - 24 Parganas free from all encumbrances whatsoever.
- (10) Thereafter by virtue of a Deed of Kobala dated 2nd day of June, 1986 corresponding to 18th Jaistha, 1393 B.S. duly registered in the office of the Sub-Registrar at Bishnupur in Book No. 1, Volume No. 43, Pages 483 to 489, Being No. 3660 for the year 1986, the said Islam-Jamadar indefeasibly sold, transferred, conveyed, assigned and assured for the consideration therein mentioned ALL THAT piece or parcel of a plot of sali land containing by estimation an area of 21 Decimals be the same a little more or less out of 42 Decimals including all casement rights and appurtenances thereto lying situate at Mouza -Amgachia, J. L. No. 93, R. S. No. 326, Touzi Nos. 85, 87 & 94, Pargana -Magura, comprised in R S; Dag No. 665 appertaining to R. S. Khatian No. 1071 under the Police Station of Bishnupur within the limits of Amgachia Gram Panchayet in the District of South 24 Parganas particularly mentioned and described in the Schedule thereunder written unto and in favour of Mussammat Amina Bibl, wife of Afsar Ali Molla of Village - Amgachia, Police Station - Bishnupur, District - South 24 Parganas Irea from all encumbrances whatsoever and thereafter the said Mussammat Amina Bibi mutated her name in respect thereof the said land in the record of rights of the concerned B.L. & L.R. Office under L. R. Khatian No. P.9039 comprised in R. S. & L. R. Dag No. 665 upon payment of relevant khajanas thereof to the said concerned authority.
- By virtue of a Deed of Kobela dated 3rd day of February, 2016 duly registered in the office of the Additional District Sub-Registrar at Bishmupur in Book No. 1, Volume No. 1613-2016, Pages 15309 to 15326. Being No. 161300594 for the year 2016, the said Mussammal Amina Bibi indeleasibly sold, transferred, conveyed, assigned and assured for the consideration therein mentioned ALL THAT piece or parcel of the said plot of sali land containing by estimation an area of 21 Decimals be the same a little more or less including all easement tights and appurtenances thereto lying situate at Mouza. Amgachia, J. L. No. 93. R. S. No. 326, Touzi Nos. 85, 87 & 94, Pargama. Magura, comprised in R. S. & L. R. Dag No. 665 appertaining to R. S. Khatian No. 1071 corresponding in

- L. R. Khatian No. P-9039 under the Police Station of Bishnupur within the limits of Angachia Gram Panchayet in the District of South 24 Parganas particularly mentioned and described in the Schedule thereunder written and more clearly delineated with Red border line in the sketch Map or Plan annexed thereto unto and in favour of the Owner No. 3.2 herein namely the said Sri Nanda Gopal Adhikari free from all encumbrances whatsoever.
- By virtue of the said two separate Deeds of Kobala the Owner No. 3.2 (12)herein namely the said Sri Nanda Gopal Adhikari became the absolute owner and seized and possessed of and/or otherwise well and sufficiently entitled to ALL THAT piece or parcel of the said plots of saliland containing by estimation a total area of 66.50 Decimals be the same a little more or less including all easement rights and appurtenances thereto lying simate at Mouza - Amgachia, J. L. No. 93, R. S. No. 326, Touzi Nos. 85, 87 & 94, Pargana - Magura, comprised in R. S. & L F. Dag No. 665 appertaining to R. S. Khatian No. 1071 corresponding to L. R. Khatian Nos. P. 1628 & P-9039 under the Police Station of Bishnupur within the limits of Amgachia Gram Panchayet in the District of South 24 Parganas free from all encumbrances whatsoever and thereafter the said Sri Nanda Gopal Adhikari mutated his name in respect thereof the saud land in the record of rights of the concerned B.L. & L.R. Office under L. R. Khatian No. 11056 comprised in R. S. & L. R. Dag No. 665 upon payment of relevant Idiajanas thereof to the said concerned authority:

# (RECITALS OF LAND OF OWNER NO. 3.3) :-

- By virtue of a Deed of Kobala duly registered in the office of the Sub-(1) Registrar at Bishnupur in Book No. I, Volume No. 55, Pages 85 to 87, Being No. 5684 for the year 1973, one Makbul Oharami indeleasibly sold, transferred, conveyed, assigned and assured consideration therein mentioned ALL THAT piece or parcel of a plot of sali land containing by estimation an area of 90 Decimals be the same a little more or less including all cusement rights and appurtenances thereto lying situate at Monza - Amgachia, J. L. No. 93, R. S. No. 326, Touzi Nos. 85, 87 & 94, Pargana - Magura, comprised in R. S. Dag No. 564 appertaining to R. S. Khanan No. 378 under the Police Station of Bishnupur within the limits of Amgachia Gram Panchayel in the then District of 24 Parganas at present South 24 Parganas particularly mentioned and described in the Schedule thereunder written unto and in favour of the said Gazi Mahabub All and Gazi Mahamud Ali free from all moumbrances whatsoever.
- By virtue of the said purchase the said Gazi Mahabuh Ali thus became the absolute owner of ALL THAT piece or parcet of a plot of sali land containing by estimation an 45 Decimals be the same a fulle more or less out of the said land measuring an area of 90 Decimals including all easement rights and appartenances thereto lying situate at Mouza: Amgachia, J. L. No. 93, R. S. No. 326, Touzi Nos. 85, 87 & 94, Pargana: Magura, comprised in R. S. Dag No. 664 appertaining to R. S. Khatan No. 378 under the Police Station of Bishnupur within the limits of Amgachia Gram Panchayet in the District of South 24 Parganas free from all

encumbrances whatsoever and thereafter the said Gazi Mahabub Alimutated his name in respect thereof the said land measuring an area of 45 Decimals alongwith other landed properties in several Dags in the record of rights of the concerned B.L. & L.R. Office under L. R. Khatian No. 252 upon payment of relevant khajamas thereof to the said concerned authority.

- By virtue of a Deed of Kobala dated 6th day of August, 2008 (3) corresponding to 21st Shravana, 1415 B.S. duly registered in the office of the Additional District Sub-Registrar at Bishnupur in Book No. 1. CD Volume No. 9, Pages 4515 to 4524, Being No. 03150 for the year 2008, the said Gazi Mahabub Ali indeleasibly sold, transferred, conveyed, assigned and assured for the consideration therein mentioned ALL THAT piece or parcel of the said plot of safi land containing by estimation an area of 45 Decimals be the same a little more or less including all casement rights and appurtenances thereto lying situate at Mouza - Amgachia, J. L. No. 93, R. S. No. 326, Touzi Nos. 85, 87 & 94 Pargana - Magura, comprised in R. S. & L. R. Dag No. 664 appertaining to R. S. Khatian No. 378 corresponding to L. R. Khatian No. 252 under the Police Station of Bishnupur within the limits of Amgachia Gram Panchayet in the District of South 24 Parganas alongwith other landed properties in several Dags particularly mentioned and described in the Schedule, thereunder written unto and in favour of the Owner No. 3.3 herein namely, Sri Hemanta Nandi free from all encumbrances whatsoever.
- By virtue of the said purchase the Owner No. 3.3 herein namely the said (4)Sri Hemanta Nandi became the absolute owner and seized and possessed of and/or otherwise well and sufficiently entitled to ALL THAT piece or parcel of the said plot of sali land containing by estimation and area of 45 Decimals be the same a little more or less including all easement rights and appurtenances thereto lying situate at Mouza - Amgachia, J. L. No. 93, R. S. No. 326, Touzi Nos. 85, 87 & 94, Pargana - Magura, comprised. in R. S. & L. R. Dag No. 664 appertaining to R. S. Khatian No. 378' corresponding to L. R. Khahan No. 252 under the Police Station of Bishmupur within the limits of Amgachia Oram Panchayet in the District of South 24 Parganas alongwith other landed properties in several Dags free from all encumbrances whatsoever and thereafter the said Sri Hemanta Nandi mutated his name in respect thereof the said land measuring an area of 45 Decimals alongwith other landed properties in several Dags in the record of rights of the concerned B.L. & L.R. Office under L. R. Khatian No. 10670 upon payment of relevant khajanas thereof to the said concerned authority.
- (5) Thereafter the concerned Sub-Divisional Land & Land Reforms Officer, South 24 Parganas converted the nature of the said land measuring an area of 45 Decimals comprised in R. S. & L. R. Dag No. 664 appertaining to L. R. Khatian No. 10670 from "Sali" land unto "Bastu" land for commercial use vide Memo No. 6/P/6/1125/SDL & LRO, Sadar Alipore dated 16.10.2015.

#### [RECITALS OF LAND OF OWNER NO. 3.4] :-

- (1) One Manick Chandra Manna alias Pramanik was the absolute and tecorded owner of ALL THAT piece of parcel of a plot of sall land containing by estimation an area of 16.50 Decimals be the same a little more or less being the divided, demarcated and separated Eatern portion of 1/3rd share of the land measuring an area of 50 Decimals out of 03 Acres 57 Decimals including all easement rights and appurtenances thereto lying situate at Mouza Amgachia, J. L. No. 93, R. S. No. 326, Touzi Nos. 85, 87 & 94, Pargana Magura, comprised in R. S. Dag No. 568 appertaining to R. S. Khatian No. 297 under the Police Station of Bishnupur within the limits of Amgachia Gram Panchayet in the then District of 24 Parganas at present South 24 Parganas free from all encumbrances whatsoever and which was acquired and owned by the said Manick Chandra Manna alias Pramanik in terms of an oral mutual Partition made amongst his other co-shares.
- (2)By virtue of a Deed of Kobala dated 7th day of April, 1962 duly registered in the office of the Sub-Registrar at Bishnupur in Book No. I, Being No 6455 for the year 1962, the said Manick Chandra Manna ulias Pramanik indefeasibly sold, transferred, conveyed, assigned and assured for the consideration therein mentioned ALL THAT piece or parcel of the said plot of sali land containing by estimation an area of 16.50 Decimals be the same a little more or less including all casement rights and appurtenances thereto lying situale at Mouza - Amegichia, J. L. No. 93, R. S. No. 326, Touzi Nos. 85, 87 & 94, Pargana - Magura, comprised in R. S. Dag No. 668 appertaining to R. S. Khatian No. 297 under the Police Station of Bishnupur within the limits of Amgachia Gram Panchavet in the then District of 24 Parganas at present South 24 Parganas particularly mentioned and described in the Schedule thereunder written unto and m. favour of Gazi Jane Alam and Gazi Taiyeb Ali free from all encumbrances whatsoever.
- Thereafter by virtue of a Deed of Kobala dated 110 day of April, 1986 (3)duly registered in the office of the Sub-Registrar at Bishnupur in Book, No. 1, Volume No. 27, Pages 421 to 426. Being No. 2354 for the year 1986, the said Gazi Jana Alam and Gazi Taiyeb Ali undefeasibly sold, transferred, conveyed, assigned and assured for the consideration therein mentioned ALL THAT piece or parcel of the said plot of sali land containing by estimation an area of 16.50 Decimals be the same a little more or less including all easement rights and appurtenances thereto lying situate at Mouza - Amgachia, J. L. No. 93, R. S. No. 326, Touzi Nos. 85, 87 & 94, Pargana - Magura, comprised in R. S. Dag No. 668 appertaining to R. S. Khatian No. 297 under the Police Station of Bishmipun within the limits of Amgachia Grum Panchayet in the District of South 24 Parganas particularly mentioned and described in the Schedule thereunder written unto and in favour of Gazi Habibulla, son of Gazi Giyas Uddin Ahamed of Village - 5 Amgachia, Police Station - Ellimupur, District - South 24 Parganas free from all encumbrances whatsoever.

- (4) One Lalit Mohan Manna of Village Amgachia was the absolute and recorded owner of ALL THAT piece or parcel of a plot of sali land containing by estimation an area of 17 Decimals be the same a little more or less out of 52 Decimals out of 01 Acre 04 Decimals including all easement rights and appurtenances thereto lying situate at Mouza Amgachia, J. L. No. 93, R. S. No. 326, Touzi Nos. 85, 87 & 94, Pargana Magura, comprised in R. S. Dag No. 668 appertaining in R. S. Khatian No. 295 under the Police Station of Bislanupur within the limits of Amgachia Gram Panchayet in the then District of 24 Parganas at present South 24 Parganas free from all encumbrances whatsoever.
- By virtue of a Deed of Kobala duly registered in the office of the Sub-(5) Registrar at Bishnupur in Book No. I, Being No 369 for the year 1961, the said Lalit Mohan Manna indeleasibly sold, transferred, conveyed, assigned and assured for the consideration therein mentioned ALL THAT piece or parcel of the said plot of sati land containing by estimation an area of 17 Decimals be the same a little more or less including all easement rights and appurtenances thereto lying situate at Mouza - Amgachia, J. L. No. 93, R. S. No. 326, Touzi Nos. 85, 87 & 94, Pargana - Magura, comprised in R. S. Dag No. 668 appertaining to R. S. Khatian No. 295 under the Police Station of Bishnupur within the limits of Amgachia Gram Panchayet in the then District of 24 Parganas at present South 24 Parganas particularly mentioned and described in the Schedule thereunder written unto and in favour of Nurjahan Bihi, Islam Ali Sardar and Osman Ali Sardar of Village - Amgachia free from all encumbrances whatsoever.
- (6) Thereafter by virtue of a Deed of Rectification dated 16th day of February, 1961 dully registered in the office of the Sub-Registrar at Bishnupur in Book No. | Being No. 645 for the year 1961 dully rectified the Dag No. of the said Deed Being No. 369 and after rectification thereof the said Nurjahan Bibl, Islam Ali Sardar and Osman Ali Sardar enjoyed and occupied the said land measuring an area of 17 Decimals as the absolute owners thereof free from all encumbrances whatsoever.
- By virtue of a Deed of Kobala dated 90 day of June. 1964 duly registered in the office of the Sub-Registrat at Bishmupur in Book No. 1, Being No 5570 for the year 1964, the said Islam Ali Sardar and Osman Ali Sardar indefeasibly sold, transferred, conveyed, assigned and assured for the consideration therein mentioned ALL THAT piece or parcel of a plot of sali land containing by estimation an area of 11 Decimals be the same a little more or less being the 2/30 share of the said land measuring an area of 17 Decimals including all easement rights and appurtenances thereto lying situate at Monza Amgachia, J. I., No., 93, R. S. No. 326. Touzi Nos. 85, 87 & 94, Pargana Magura, comprised in R. S. Dag No. 668 appertaining to R. S. Khetian No. 295 under the Police Station of Bishmupur within the limits of Amgachia Gram Panchayet in the then District of 24 Parganas at present South 24 Parganas particularly mentioned and described in the Schedule thereunder written unloand in favour of their

co-share namely the said Nurjahan Bibi free from all encumbrances whatsoever,

- (8) Thus the said Nurjahan Bibi became the absolute owner of ALL THAT piece or parcel of the said plot of sali land containing by estimation an area of 17 Decimals be the same a little more or less including all casement rights and appurtenances thereto lying situate at Mouza Amgachia, J. L. No 93, R. S. No. 326, Touzi Nos. 85, 87 & 94, Pargana Magura, comprised in R. S. Dag No. 668 appertaining to R. S. Khatian No. 295 under the Police Station of Bishnupur within the limits of Amgachia Gram Panchayet in the then District of 24 Parganas at present South 24 Parganas free from all encumbrances whatsoever
- (9) Thereafter by virtue of a Deed of Kobala dated 9th day of November, 1971 duly registered in the office of the Sub-Registrar at Bishnupur in Book No. 1. Being No. 9586 for the year 1971, the said Murjahan Bibi, indefeasibly sold, transferred, conveyed, assigned and assured for the consideration therein mentioned ALL THAT piece or parcel of the said plot of sali land containing by estimation an area of 17 Decimals be the same a little more or less including all easement rights and appurtenances thereto lying situate at Mouza - Amgachia, J. L. No. 93, R. S. No. 326, Touza Nos. 85, 87 & 94, Pargana - Magura, comprised in R. S. Dag No. 668 appertaining to R. S. Khattan No. 295 under the Police Station of Bishmupur. within the limits of Amgachia Gram Panchayet in the then District of 24 ... Parganas at present South 24 Parganas particularly mentioned and described in the Schedule thereunder written unto and in favour of Bijov Chandra Manna, son of Labit Mohan Marma free from all encumbrances. whatsoever.
- (10) By virtue of a Deed of Kobala dated 7th day of March, 1995 duly registered in the office of the Sub-Registrar at Hishnupur in Book No. t, Volume No. 25, Pages 111 to 114, Being No. 2236 for the year 1999. the said Bijoy Chandra Manna indefeasibly sold, transferred, conveyed, assigned and assured for the consideration therein mentioned ALL THAT piece or parcel of the said plot of salt land containing by estimation an area of 17 Decimals be the same a little more or less including all casement rights and apportenances thereto lying situate at Mouza - Amgachia, J. L. No. 93, R. S. No. 326, Touzi Nos. 85, 87 & 94, Pargane - Maguez, comprised in R. S. Dag No. 668 apportanting to R. S. Khatian No. 295 under the Police Station of Bishnupur within the limits of Amgachia Gram Panchayet in the District of South 24 Parganas particularly mentioned and described in the Schedule thereunder written unto and mi favour of Musammad Mamuda Bib, wife of Caza Habibulla of Village -Amgachia, Police Station - Bihnupur, District - South 24 Parganas free from all encumbrances whatsoever,
- (11) By virtue of the said two separate Deeds of Kobala the said Gazi Habibulla and Musammad Mainuda Bibi thus became the absolute owners of ALL THAT piece or parcel of the said plots of sali land containing by estimation a total area of 33.50 Decimals be the same a little more or less

l

including all easement rights and appurtenances thereto lying situate at Mouza - Amgachia, J. L. No. 93, R. S. No. 326, Touzi Nos. 85, 87 & 94, Pargana - Magura, comprised in R. S. Dag No. 668 appertaining to R. S. Khatian Nos. 295 & 297 under the Police Station of Bishnupur within the limits of Amgachia Gram Panchayet in the District of South 24 Parganas free from all encumbrances whatsoever and thereafter the said Gazi Habibulla wrongly mutated his name in respect thereof the said land measuring an area of 33.50 Decimals in the record of rights of the concerned B.L. & L.R. Office under L. R. Khatian No. 1297 upon payment of relevant khajanas thereof to the said concerned authority.

- By virtue of a Deed of Kohala dated In day of June, 2011 (12)corresponding to 17" Jaistha, 1418 B.S. duly registered in the office of the District Sub-Registrar - IV at Alipore, South 24 Parganas in Book No. I, CD Volume No. 14, Pages 1353 to 1368, Being No. 04075 for the year 2011, the said Gazi Habibulla and Musammad Mamuda Biliindefeasibly sold, transferred, conveyed, assigned and assured for the consideration therein mentioned ALL THAT piece or parcel of a plot of sali land containing by estimation an area of 24 Decimals be the same alittle more or less out of the said land measuring an area of 33.50 Decimals including all easement rights and appurtenances thereto lying situate at Mouza - Amgachia, J. L. No. 93, R. S. No. 326, Touzi Nos. 85, 87 8, 94, Pargana - Magura, comprised m R S & L R Dag No. 668 appertaining to R. S. Khanim Nos. 295 & 297 corresponding to L. R. Khatian No. 1297 under the Police Station of Eishnupur within the limits of Amgachia Gram Panchayet in the District of South 24 Parganas particularly mentioned and described in the Schedule thereunder written and more clearly delineated with Red border line in the sketch Map or Plan annexed thereto unto and in favour of the Owner No. 3.4 herein namely Smt. Sikha Bera free from all encumbrances whatsoever
- (13) One Upendranath Naskar was the absolute and recorded owner of ALL THAT piece or parcel of a plot of sali land containing by estimation an area of 42 Decimals be the same a little more or less out of 01.33 Acres out of 01.45 Acres including all casement rights and appurtenances thereto lying situate at Mouza Amgachia, J. L. No. 93, R. S. No. 326, Touzi Nos. 85. 87 & 94, Pargana Magura, comprised in R. S. Dag No. 665 appertaining to R. S. Khatian No. 1071 under the Police Station of Eishnupur within the limits of Amgachia Gram Panchayet in the then District of 24 Parganas at present South 24 Parganas free from all encumbrances whatsnever
- (14) By virtue of a Deed of Kobala dated 9th day of April, 1976 duly registered in the office of the Sub-Registrar at Bishnupur in Book No. 1, Volume No. 26, Pages 276 to 278, Being No. 34 17 for the year 1976, the said Upendranath Naskar indefeasibly sold, transferred conveyed, assigned and assured for the consideration therein mentioned ALL THAT piece or parcel of the said plot of sali land containing by estimation an area of 42 Decimals be the same a little more or less including all casement rights and appurtenances thereto lying situate at Mouza Amgachia J. L. No. 93, R. S. No. 326, Touzi Nos. 85, 87 & 94.

Pargana - Magura, comprised in R. S. Dag No. 565 appertaining to R. S. Khatian No. 1071 under the Police Station of Bishnupur within the limits of Amgachia Grain Panchayet in the then District of 24 Parganas at present South 24 Parganas particularly mentioned and described in the Schedule-thereunder written unto and in favour of Jumman Ali Gazi of Village - Amgachia free from all encumbrances whatsoever.

- [15] By virtue of a Deed of Kobala dated 9th day of April, 1976 duly registered in the office of the Sub-Registrar at Bishnupur in Book No. I, Being No. 3418 for the year 1976, the said dumman Ali Gazi indeleasibly sold, transferred, conveyed, assigned and assured for the consideration therein mentioned ALL THAT piece or parcel of the said plot of sali land containing by estimation an area of 42 Decimals be the same a little more or less including all easement rights and appurenances, thereto lying situate at Mouza - Amgachia, J. L. No. 93, R. S. No. 326, Touzi Nos. 85, 87 & 94, Pargana - Magura, comprised in R. S. Dag No. 665 appertaining to R. S. Khaiian No. 1071 under the Police Station of Bishnupur within the limits of Amgachia Gram Panchayet in the them District of 24 Parganas at present South 24 Parganas particularly mentioned and described in the Schedule thereunder written unto and in layour of Islam Jamadar, son of Late Fakir Mohammad Jamadar of Village -Amgachia, Police Station - Bishnupur, District - 24 Parganas free from all encumbrances whatsoever.
- [16] Thereafter by virtue of a Deed of Kobala dated 2nd day of June, 1986. corresponding to 1811 Jaistha, 1393 B.S. duly registered in the office of the Sub-Registrar at Bishmipur in Book No. 1, Volume No. 43, Pages 475 to 481, Being No. 3659 for the year 1986, the said Islam, Jamadar indefeasibly sold, transferred, conveyed, assigned and assured for the consideration therein mentioned ALL THAT piece or parcel of a plot of sali land containing by estimation an area of 21 Decimals be the same a little more or less out of 42 Decimals including all easement rights and appurtenances thereto lying situate at Mouza -Amgachia, J. L. No. 93, R. S. No. 326, Touzi Nos. 85, 87 & 94, Pargana -Magura, comprised un R S. Dag No. 665 appertaining to R. S. Khatian No. 1071 under the Police Station of Bishnupur within the limits of Amgachia Gram Panchayer in the District of South 24 Parganas particularly mentioned and described in the Schedule thereunder written unto and in favour of Gazi-Habibulla, son of Gyas Uddin Aliamed of Village - Amgachia, Police Station Bishnupur, District = South 24 Parganas free from all encumbrances whatsoever and thereafter the said Gazi Habibulla mutated his name in respect thereof the said land in the record of rights of the concerned B.L. & L.R. Office under L. R. Khatian No. P-1297 comprised in R. S. & L. R. Dag No. 665 upon payment of relevant khajanas thereof to the said concerned authority.
- (17) By virtue of a Deed of Kobala dated 1st day of June, 2011 corresponding to 17st Jaistha, 1418 B.S. duly registered in the office of the District Sub-Registrar IV at Afipore, South 24 Parganas in Book No. 1. CD Volume No. 14. Pages 1369 to 1382; Berng No. 04076.

\* IN

for the year 2011, the said Gazi Habibulla indefeasibly sold, transferred, conveyed, assigned and assured for the consideration therein mentioned ALL THAT piece or parcel of the said plot of sali land containing by estimation an area of 21 Decimals be the same a little more or less including all easement rights and appurtenances thereto lying situate at Mouza - Amgachia, J. L. No. 93, R. S. No. 326, Touzi Nos. 85, 87 & 94, Pargana - Magura, comprised in R. S. B. L. R. Dag No. 665 appertaining to R. S. Khatian No. 1071 corresponding to L. R. Khatian No. P. 1297 under the Police Station of Bishnipur within the limits of Augachia Gram Panchayet in the District of South 24 Parganas particularly mentioned and described in the Schedule thereunder written and more clearly delineated with Red border line in the sketch Map or Plan armexed thereto unto and in favour of the Owner No. 3.4 herein namely the said Smt. Sikha Bera free from all encumbrances whatsoever.

- (18) One Tarun Chandra Sardar & others was the absolute owner of ALL THAT piece or parcel of a plot of sali land containing by estimation an area of 53 Decimals be the same a little more or less including all easement rights and appurtenances thereto lying situate at Monza Amgachia, J. L. No. 93. R. S. No. 326, Touzi Nos. 85, 87 & 94, Pargana Magura, comprised in C. S. Dag No. 670 appertaining to C. S. Khanan No. 605 under the Police Station of Bishmupur within the limits of Amgachia Gram Panchayet in the then District of 24 Parganas at present South 24 Parganas free from all encumbrances whatsoever
- By virtue of a Deed of Kobula dated 61" day of December, 1944 duly (19)registered in the office of the Sub-Registrar at Bishnupur in Book No. 1, Being No. 3853 for the year 1944, the said Tarun Chandra Sardar & others indefeasibly sold, transferred, conveyed, assigned and assured for the consideration therem mentioned ALL THAT piece or parcel of the said plot of sall land contaming by estimation an area of 53 Decimals be the same a little more or less including all easement rights and appurtenances thereto lying situate at Mouza - Amgachia, J. L. No. 93, R. S. No. 326, Touzi Nos. 85, 87 & 94, Pargana - Magura, comprised in C. S. Dag No. 670 appertaining to C. S. Khatian No. 605 under the Police Station of Bishnupur within the limits of Amgachia Gram Panchayet in the then District of 24 Parganas at present South 24 Parganas particularly mentioned and described in the Schedule thereunder written unto and in layour of Sri Kalo Bag free from all encumbrances whatsoever and thereafter the said Sri Kalo Bag murated his name in the Revisional Settlement in respect thereof the said land measuring an area of 53 Decimals under R S Khatian No. 1070 comprised in R. S. Dag No. 670 upon payment o relevant khajanas thereof to the said concerned authority
- (20) While remained in absolute possession and enjoyment thereof the said Kalo Bag died intestate leaving behind him his surviving wife namely Smt.
  Gouri Bala Bag and our daughters namely Smt. Purnima Bala Dhora, Smt.
  Sukla Bala Shee, Smt. Jogi Bala Malik & Smt. Patal Bala Sardar as his
  only legal heirs and successors and accordingly upon the demise of the said
  Kalo Bag the said land left by him devolved upon his said legal heirs and

successors to the extent of undivided equal share each in accordance with. the Hindu Law of Succession.

- By virtue of a Deed of Kobala dated Ist day of August, 1986 duly. registered in the office of the Sub-Registrar at Bishnupur in Book No (21)I. Volume No. 55, Pages 85 to 92, Being No. 5376 for the year 1986, the said Smt. Gouri Bala Bag, Suit. Purnima Bala Dhara, Smt. Sukla Bala Shee, Smt. Jogi Bala Malik and Smt. Patal Bala Sardar indefeasibly sold, transferred, conveyed, assigned and assured for the consideration therein mentioned ALL THAT piece or parcel of a plot of sali land containing by estimation an area of 36 Decimals be the same a little more or less excepting the Southern portion measuring an area of 17 Decimals including all easement rights and appurtenances thereto lying situate at Mouza - Amgachia, J. L. No. 93, R. S. No. 325, Touzi Nos. 85, 87 & 94, Pargana - Magnra, comprised in C. S. Khatian No. 605 corresponding to R. S. Dag No. 570 appertaming to R. S. Khatian No. 1070 under the Police-Station of Bishnupur within the limits of Amgachia Gram Panchayet in the District of South 24 Parganas particularly mentioned and described in the Schedule therounder written unto and in lavour of Musammad Mamuda Bibi, wife of Gazi Habibulla of Village - Amgachia, Police Station -Bishnupur, District - South 24 Parganas free from all encumbrances whatsoever
- One Sn Atul Chandra Pramanik and Sn Nakul Chandra Pramanik were the absolute and recorded owners of ALL THAT piece or parcel of a plot of sali land containing by estimation an area of 48 Decimals be the same a little more or less including all easement rights and appurtenances thereto lying situate at Mouza Amgachia, J. L. No. 93, R. S. No. 326, Touzi Nos. 85, 87 & 94, Pargana Magura, comprised in R. S. Dag No. 667 appertaining to R. S. Khatian No. 297 under the Police Station of Bishnupur within the limits of Amgachia Gram Panchayet in the then District of 24 Parganas at present South 24 Parganas free from all encumbrances whatsoever
- Registrar at Bishmapur in Book No. 1, Being No. 7542 for the year 1965, the said Sri Atul Chandra Pramanik and Sri Nakul Chandra Pramanik indefeasibly sold, transferred, conveyed, assigned and assured for the consideration therein mentioned ALL THAT piece or parcel of the said plot of salt land containing by estimation in area of 48 Decimals be the same a little more or less including all easement rights and appurtenances thereto lying situate at Mouza. Amgachia, J. J. No. 93, K. S. No. 326, Touzi Nos. 85, 87 & 94, Pargana. Magura, comprised in R. S. Dag No. 567 appertaining to R. S. Khanan No. 297 under the Police Station of Bishnupur within the limits of Amgachia Gram Panchayet in the then District of 24 Parganas at present South 24 Parganas particularly mentioned and described in the Schedule thercunder written into and in favour of Sri Balaram Naskar free from all engumbrances whatsoever.

- Thereafter by virtue of a Deed of Robala dated 15th day of September, 1980 duly registered in the office of the Sub-Registrar at Bishmupur in (24)Book No. 1, Volume No. 65, Pages 153 to 156, Being No. 5948 for the year 1980, the said Sri Balaram Naskar indeleasibly sold, transferred, conveyed, assigned and assured for the consideration therein mentioned ALL THAT piece or parcel of the said plot of sali land containing by estimation an area of 48 Decimals be the same a little more or less including all easement rights and appurtenances thereto lying situate at Mouza - Amgachia, J. L. No. 93, R. S. No. 326, Touzi Nos. 85, 87 & 94. Pargana - Magura, comprised in R. S. Dag No. 567 appertaining to R. S. Khatian No 297 under the Police Station of Bishnupur within the limits of Amgachia Gram Panchayet in the their District of 24 Parganas at present South 24 Parganas particularly mentioned and described in the Schedule thereunder written unto and in favour of the said Musammad Mamuda Bibi free from all encumbrances whatsoever.
- (25) One Ajgar Ali was the absolute owner of ALL THAT piece or parcel of a plot of sali land containing by estimation an area of **B4 Decimals** be the same a little more or less out of 05 Acres 35 Decimals including all easement rights and appurtenances thereto lying situate at Mouza Amgachia, J. L. No. 93, R. S. No. 326, Touzi Nos. 85, 87 & 94, Pargana Magura, comprised in C. S. Dag No. 560 appertaining to C. S. Khatian No. 488 under the Police Station of Bishmupur within the limits of Amgachia Gram Panchayet in the then District of 24 Parganas at present South 24 Parganas free from all encumbrances whatsoever.
- By virtue of a Deed of Kobala dated 11th day of July, 1952 duly registered in the office of the Sub-Registrar at Bishnupur in Book No. [26]I. Being No. 3005 for the year 1952, the said Algar Ali indefeasibly assured for sold, transferred, conveyed, assigned and consideration therein mentioned ALL THAT piece or parcel of the said plot of sali land comaining by estimation an area of 64 Decimals be the same a little more or less including all easement rights and applittenances thereto lying situate at Mouza - Amgachia, J. L. No. 93, R. S. No. 326, Touri Nos 85, 87 & 94 Pargana - Magura, comprised in C. S. Dag No. 660 appertaining to C. S. Khansa No. 488 under the Police Station of Bishaupur within the limits of Amgachia Gram Panchayet in the then District of 24 Parganas at present South 24 Parganas particularly mentioned and described in the Schedule thereunder written unto and in layour of Gazi Taiyeb Ali and Gazi Shaho Alam free from all engumbrances whatsoever and thereafter the said Gazi Taiyeb Ah mutated his name in the Revisional Settlement in respect of the land measuring an area of 42 Decimals out of 84 Decimals under R. S. Khatian No. 1009 upon payment of relevant khajanas thereof to the saul concerned authority
- [27] By virtue of a Deed of Kobala dated 210 day of January, 1985 duly registered in the office of the Sub-Registrar at Bishnupur in Book No. 1, Volume No. 5, Pages 337 to 341, Being No. 447 for the year [085, the said Gazi Taiyeb Ali indefeasibly sold, transferred, conveyed, assigned and assured for the consideration therein mentioned

- 1

ALL THAT piece or parcel of a plot of sall land containing by estimation an area of **09 Decimals** be the same a little more or less excepting the Northen portion measuring an area of 33 Decimals including all easement rights and appurtanances thereto lying situate at Monza - Amgachia, J. L. No. 93, R. S. No. 326, Tonzi Nos. 85, 87 & 94, Pargana - Magura, comprised in C. S. Khatian No. 488 corresponding to R. S. Dag No. 660 appertaining to R. S. Khatian No. 1009 under the Police Station of Bishnupur within the limits of Amgachia Gram Panchayet in the District of South 24 Parganas particularly mentioned and described in the Schedule thereunder written unto and in favour of the said Musammad Mamuda Bibi free from all encumbrances whatsoever.

- By virtue of the said three separate Deeds of Kobala the said Musammad (28)Mamuda Bibi thus became the absolute owner of ALL THAT piece or parcel of the said plots of sali land containing by estimation a total area of 93 Decimals be the same a little more of less including all easement rights and appurtenances thereto lying situate at Mouza - Amgachia, J. L. No. 93, R. S. No. 326, Tottzi Nos. 85, 87 & 94, Pargana - Magura, comprised in C. S. Khatian Nos. 605 & 488 corresponding to R. S. Dag Nos. 670 (land measuring an area of 36 Decimals), 667 (land measuring an area of 48 Decimals) & 660 (land measuring an area of 69 Decimals) appertaining to R. S. Khatian Nos. 1070, 297 & 1009 under the Police Station of Bishnupur, within the limits of Amgachia Grant Panchayet in the District of South 24 Parganas free from all encumbrances whatsoever and thereafter the said Musammad Mannuda Bib) mutated her trame in respect thereof the said land measuring an area of 93 Decimals alongwith other landed properties in the record of rights of the concerned B.L. & L.R. Office under L. R. Khatian No. P-300 upon payment of relevant khajanas thereof to the said concerned authority,
- By virtue of a Deed of Kobala dated Ist day of June, 2011 (29)corresponding to 17th Jaistha, 1418 B.S. duly registered in the office of the District Sub-Registrar - IV at Alipore, South 24 Pargarias in Book No. 1, CD Volume No. 14, Pages 1395 to 1410, Being No. 04077 for the year 2011, the said Musaumad Mamuda Bibi indefeasibly sold, transferred, conveyed, assigned and assured for the consideration therein membered ALL THAT piece or parcel of a plot of sall land containing by estimation a total area of 69 Decimals be the same a little more or less out of the said land measuring an area of 93 Decimols. including all easement rights and appurtenances thereto lying situate at Mouza - Amgachia, J. L. No. 93, R. S. No. 326, Pouzi Nos. 85, 87 & 94, Magura, comprised in C. S. Khatian Nos., 505 & 488 corresponding to R. S. & L. R. Dag Nos. 670 fland measuring an area of 36 Decimals), 667 (hand measuring an area of 24 Decimals out of 48 Decimals) & 660 (fand measuring an area of 09 Decimals) appertaining to R. S. Khalian Nos. 1070, 297 & 1009 corresponding to L. R. Khalian No. P-300 under the Police Station of Bishnupur within the lumbs of Amgachia Gram-Panchayer in the District of South 24 Parganas particularly mentioned and described in the Schedule thereunder written and more clearly defineated with Red border line in the sketch Map or Plan annexed thereto unto and in

5 Y

favour of the Owner No. 3.4 herein namely the said Smt. Sikha Bera free from all encumbrances whatsoever.

- [30] One Upendranath Naskar was the absolute and recorded owner of ALL THAT piece or parcel of a plot of sali land containing by estimation an area of 45.50 Decimals be the same a little more or less out of 91 Decimals including all easement rights and appurtenances thereto lying situate at Mouza Amgachia, J. L. No. 93, R. S. No. 326, Touzi Nos. 85, 87 & 94, Pargana Magura, comprised in R. S. Dag No. 665 appertaining to R. S. Khatian No. 1071 under the Police Station of Bishnupur within the limits of Amgachia Gram Panchayet in the then District of 24 Parganas at present South 24 Parganas free from all encumbrances whatsoever.
- (31) By virtue of a Deed of Kobala dated 9th day of April, 1976 duly registered in the office of the Sub-Registrar at Biahnupur in Book No. I, Being No. 3416 for the year 1976, the said Upendranath Naskar indefeasibly sold, transferred, conveyed, assigned and assured for the consideration therein mentioned ALL THAT piece or parcel of the said plot of sait land containing by estimation an area of 45.50 Decimals be the same a little more or less including all casement rights and appurtenances thereto lying situate at Mouza. Amgachia, J. L. No. 93, R. S. No. 326, Fouzi Nos, 85, 87 & 94, Pargana. Magura, comprised in R. S. Dag No. 665 appertaining to R. S. Khatian No. 1071 under the Police Station of Bishnupur within the limits of Amgachia Gram Panchayet in the then District of 24 Parganas at present South 24 Parganas particularly mentioned and described in the Schedule thereunder written unto and in favour of Aasura Khatun Bibi free from all encumbrances whotsoever.
- (32) By virtue of a Deed of Giff duly registered in the office of the Sub-Registrar at Bishnupur in Book No. 1, Volume No. 70, Pages 185 to 187, Being No. 5434 for the year 1980, the said Aasura Khatun Bibi in consideration natural love and affection transferred, conveyed, assigned and assured ALL THAT piece or parcel of the said plot of sall land containing by estimation an area of 45.50 Decimals be the same a little more or less including all easement rights and appurtenances thereto lying situate at Mouza Amgachia, J. L. No. 93, R. S. No. 326, Touzi Nos. 85, 87 & 94 Pargana Magura, comprised in R. S. Dag No. 665 appertaining to R. S. Khatian No. 1071 under the Police Station of Bishnupur within the limits of Amgachia Gram Panchayet in the then District of 24 Parganas at present South 24 Parganas particularly mentioned and described in the Schedule thereunder written unto and in favour of Akhar Ali Gazi free from all encumbrances whatsoever.
- [33] By virtue of a Deed of Kobala dated 5th day of January, [993 duly registered in the office of the Sub-Registrar at Bishnupur in Book No. 1, Volume No. 4, Pages 67 to 72. Being No. 52 for the year 1993, the said Akbar Ali Gazi indefeasibly sold, transferred, conveyed, assigned and assured for the consideration therein mentioned ALL THAT piece or parcel of the said plot of salt land containing by estimation an area of 45.50 Decimals be the same a little more or less including all easement

rights and appurtenances thereto lying situate at Mouza - Amgachia, J. L. No. 93, R. S. No. 326, Touzi Nos. 85, 87 & 94, Pargana - Magura, comprised in R. S. Dag No. 665 appertaining to R. S. Khatian No. 1071 under the Police Station of Bishnupur within the limits of Amgachia Gram Panchayet in the District of South 24 Parganas particularly mentioned and described in the Schedule thereunder written unto and in favour of Gazi Sariat Ali, son of Late Gazi Samad Ali of Village - Amgachia, Police Station - Bishnupur, District - South 24 Parganas free from all encumbrances whatsoever and thereafter the said Gazi Sariat Ali mutated his name in respect thereof the land measuring an area of 45 Decimals in the record of rights of the concerned B.L. & L.R. Office under L. R. Khatian No. P-1627 comprised in R. S. & L. R. Dag No. 665 upon payment of relevant khajanas thereof to the said concerned authority.

- By virtue of a Deed of Robala dated 3rd day of April, 2012 corresponding to 20m Chaitra, 1418 B.S. duly registered in the office of the Additional Registrar of Assurances - Lat Kolkata in Book No. I. CD Volume No. 7, Pages 1794 to 1809, Being No. 02966 for the year 2012, the said Gazi Sanat Ali indefeasibly sold, transferred, conveyed, assigned and assured for the consideration therein mentioned ALL THAT piece or parcel of the said plot of sali land containing by estimation are area of 45 Decimals be the same a little more of less including all easement rights and appurtenances thereto lying situate at Mouza - Amgachia, J. L. No. 93, R. S. No. 326, Touzi Nes. 85, 87 & 94. Pargana - Magura, comprised in R. S. & L. R. Dag No. 665 appertaining to R. S. Khatian No. 1071 corresponding to L. R. Khatian No. P-1627 under the Police Station of Bishmupur within the limits of Amgachia Gram Panchayet in the District of South 24 Parganas alongwith other landed properties at Mouza : Krishnarampur particularly mentioned and described in the Schedule thereunder written unto and in Javour of the Owner No. 3.4 herein namely the said Smt. Sikha Bera free from all encumbrances whatsoever.
- By virtue of the said four separate Deeds of Kobala the Owner No. 3.4 (35)herein namely the said Smt. Sikha Bera thus became the absolute owner. and seized and possessed of and/or otherwise well and sufficiently. entitled to ALL THAT piece or parcel of the said plots of sali landcontaining by estimation a total area of 159 Decimals be the same a little more or less including all easement rights and appurtenances thereto lying situate at Mouza - Amgachia, J. L. No. 93, R. S. No. 326, Touzi Nos. 85, 87 & 94, Pargana - Magura, comprised in C. S. Khatian Nos. 605 & 488 comprised in R. S. & L. R. Dag Nos. 668 (land measuring an area of 24 Decimals), 665 (land measuring all area of 66 Decimals), 670 (land measuring an area of 36 Decimals), 667 (land measuring an area of 24 Decimals), 660 (land measuring an area of 09 Decimals) appertaining to R . S. Khatian Nos. 295, 297, 1071, 1070 & 1009 corresponding to L. R. Khatian No. 1297, P-1297, P-300 & P-1627 under the Police Station of Bishmupur within the limits of Amgachia Gram Panchayet in the District of South 24 Pargains free from all engimbrances whatsoever and thereafter the said Sml. Sikha Bera mutated her name in respect thereof the said land

measuring an area of 159 Decimals in the record of rights of the concerned B.L. & L.R. Office under L. R. Khatian No. 10664 upon payment of relevant khajanas thereof to the said concerned authority.

(36) Thereafter the concerned Sub-Divisional Land & Land Reforms Officer, South 24 Parganas converted the nature of the land measuring an area of 138 Decimals comprised in R. S. & L. R. Dag Nos. 660 (land measuring an area of 09 Decimals), 665 (land measuring an area of 45 Decimals out of 66 Decimals), 667 (land measuring an area of 24 Decimals), 668 (land measuring an area of 36 Decimals) appertaining to L. R. Khatian No. 10664 from "Sali" land into "Bastu" land for commercial use out of the said total purchased land measuring an area of 159 Decimals vide Memo No. 57(C)/88/2628/P/14 dated 27:05.2015.

#### OWNERSHIP OF THE OWNERS HEREIN :-

οX.

By virtue of said purchase the Owners herein the said M/s. Joyotu Land Development Private Limited, Sri Nanda Gopal Adhikari, Sri Hemanta Nandi and Smt. Sikha Bera thus became the absolute owners to the extent of undivided respective share each and jointly seized and possessed of and/or otherwise well and sufficiently entitled to ALL THAT piece or parcel of the said plots of bastir and sali land containing by estimation a total area of 352 Decimals be the same a little more or less including all casement rights and appurtenances thereto lying situate at Mouza - Amgachia, J. L. No. 93, R. S. No. 326. Touzi Nos. 85, 87 & 94, Pargana - Magura, comprised in R. S. & L. R. Dag Nos. 659 (bastu land measuring an area of 26.40 Decimals for commercial use and sali land measuring an area of 22:10 Decimals), 665 (bastu land measuring an area of 45 Decimals for commercial use and sali land measuring an area of 87 50. Decimals), 664 (bastn land measuring an area of 45 Decimals for commercial use), 660 (bastul land measuring an area of 09 Decimals and sali land measuring an area of 33 Decimals), 667 (bastu land measuring an area of 24 Decimals), 668 (bastu land measuring an area of 24 Decimals) & 670 (bastu land measuring an area of 36 Decimals) appertaining to R. S. Khatian Nos. 442, 1071, 295, 297, 378, 1070 & 1009 corresponding to L. R. Khatian Nos. 9378, 11056, 10670 & 10664 under the Police Station of Bishrupur within the limits of Amgachia Gram Panchayet in the District of South 24 Pargamas particularly mentioned and described in the First Schedule Part - I hercunder written and hercinalter called and referred to as the "MOTHER LAND" free from all encumbrances, hens, lispendens, charges, attachments, claims and demands in any manner whatsoever

#### LAND TO BE DEVELOPED :-

ALL THAT piece or parcel of the plots of bastn and sali land containing by estimation a total area of 307.90 Decimals be the same a little more or less being the part or portion of the said Mother Land measuring an area of 352 Decimals including all easement rights and appurtenances thereto lying situate at Mouza - Amgachia, J. L. No. 93, R. S. No. 326, Touzi Nos. 85, 87 & 94, Pargana - Magura, comprised in R. S. & L. R. Dag Nos. 659 [bastn land]

οÝ

measuring an area of 26.40 Decimals for commercial use), 665 (bastu land measuring an area of 45 Decimals for commercial use and sali land measuring an area of 87.50 Decimals), 664 (bastu land measuring an area of 45 Decimals for commercial use), 660 (bastu land measuring an area of 99 Decimals and sali land measuring an area of 11 Decimals out of 31 Decimals), 667 (bastu land measuring an area of 24 Decimals), 668 (bastu land measuring an area of 24 Decimals), 668 (bastu land measuring an area of 36 Decimals) appertaining to R. S. Khatian Nos. 442, 1071, 295, 297, 378, 1070 & 1009 corresponding to L. R. Khatian Nos. 9378, 11056, 10670 & 10664 under the Police Station of Bishnupur within the limits of Amgachia Gram Panchayet in the District of South 24 Parganas particularly mentioned and described in the First Schedule Part - II hereunder written and heremafter called and referred to as the "ENTIRE PROPERTY" to be developed by two Phases being Phase - I and Phase - II.

- 5.1.2. Absolute Entitlement: In the manner stated above, the Owners herein have become the sole and absolute Owners to the extent of respective share each of the said entire Property. No person or persons other than the Owners herein have any right, title and/or interest of any nature whatsoever in the said entire Property or any part thereof.
- 5.1.3. Non Encumbrances: The right, title and interest of the Owners in the said entire Property is free from all encumbrances whatsoever and they have a good and marketable title thereto.
- 5.1.4. No Requisition, Acquisition and Attachment: The Owners confirm that the said entire Property or any part thereof is at present not affected by any requisition or acquisition or alignment of any authority or authorities under any law and no notice or intimation about any such proceedings have been received or come to the notice of the Owners and neither the said entire Property nor any part thereof has been attached and/or is liable to be attached under any decree or order of any Court of Law or due to income Tax. Revenue or any other Public Demand
- 5.1.5. No Litigation: The Owners confirm that there are no suits and/or proceedings and/or litigations pending in respect of the said entire Property or any part thereof
- Absolute Possession: the said entire Property and every part thereof is fully under the possession of the Owners benein.
- 5.2. Decision to Develop: The Owners herem journly have decided to develop the said entire Property and construction of a multi-storied Housing Complex by two Phases being Phase I and Pahse II particularly mentioned and described in the First Schedule Part III & Part IV hereunder written comprising of several ownership buildings thereon together with various common service areas, amenities and facilities to be appended thereto the said proposed Housing Complex through the Developer herein.

12 V

- 5.3 Background of the Developer The Developer is carrying on business of construction and development of real estate and has infrastructure and expertise in this field.
- 5.4. Offer of Development: The Owners herein jointly have approached the Developer and made the above representations and have requested the Developer to take up the development of the said entire Property.
- 5.5. Reliance on Representations: Relying on the representations of the Owners, the Developer herein has agreed to develop and commercially exploit the said entire Property by constructing the said proposed Housing Complex comprising of several buildings in two Phases being Phase I and Phase II consisting of different Flats/Units/Car Parking Spaces/Shops and/or other areas or spaces thereon together with various common service areas, amenities and facilities to be appended thereto the said Housing Complex particularly mentioned and described in the Fourth Schedule hereunder written and/or in accordance with the sametioned building Plan vide No. 460/590/KMDA dated 05.05.17 for construction of the said (G+IV) storied ownership building thereon in Phase I and the Phase II also will be constructed in accordance with the building Plan to be sanchoned from the Amgachia Gram Panchayet and/or other concerned authority or authorities.
- 5.6. Construction of Phase I: The Developer herein will be liable and responsible to construct the part of portion of the said proposed Housing Complex in Phase I at its own costs and expenses on and upon the bastn land containing by estimation an area of 26.40 Decimals be the same a little more of less lying situate at Mouza Amgachia, J. L. No. 93, R. S. No. 326, Touri Nos. 85, 87 & 94, Pargana Magura, comprised in R. S. & L. R. Dag No. 659 appertaining to L. R. Khatian No. 9378 under the Police Station of Bishnupur within the limits of Amgachia Gram Panchayet in the District of South 24 Parganas in accordance with the said sanctioned building Plan vide No. 460/590/KMDA dated 05.05.17.
- Construction of Phase II : The Developer herein will also be hable and responsible to construct the part or portion of the said proposed Housing Complex in Phase II at its own costs and expenses on and upon the bastu and sali land containing by estimation an area of 281.50 Decimals be the same a little more or less lying situate at Mouza Amgachia, J. L. No. 93, R. S. No. 326, Touri Nos. 85, 87 & 94, Pargana Magura, comprised in R. S. & L. R. Dag Nos. 665, 664, 660, 667, 668 & 670 appertaining to L. R. Khatlan Nos. 11056, 10670 & 10664 under the Police Station of Bishmopur within the limits of Amgachia Gram Panchayet in the District of South 24 Parganas in accordance with the building Plan to be sanctioned from the Amgachia Gram Panchayet and/or other concerned authority or authorities.
- 6 Appointment and Commencement :
- Appointment and Acceptance; The Owners do and each of them doth hereby appoint the Developer as the Developer of the said entire Property.

П

and the Developer doth hereby accept such appointment. By virtue of such appointment, the Owners do and each of them doth hereby grant and assign, subject to what have been hereunder provided, exclusive right to the Developer to build upon and exploit commercially the said entire Property by constructing of the said Housing Complex in two Phases and dealing with the same after setting aside the Owners' Allocation (defined below).

6.2. Commencement and Tenure: Consequent to such appointment and acceptance of appointment, this Agreement commences and shall be deemed to have commenced on and with effect from the date of execution as mentioned above and this Agreement shall remain valid and in force till the development is completed in all respects and all obligations of the Parties towards each other stands fulfilled and performed.

#### 7. Owners' Consideration :

× V.

- 7.1. Owners' Allocation: The Developer shall, at its own costs and expenses, construct, finish, complete and deliver to the Owners, undisputed possession of 30% share of the built up area which includes entire Third Floor, Two Flats being Nos. B & F having a built up area of 792 Sq.R. each more or less on the Fourth Floor and six Car Parking Spaces being Nos. C7, C8, C9. C10, C11 & C12 on the Ground Floor as per drawing of the said proposed Housing Complex in Phase - I and it is further agreed by the Developer to allocate the 30% share of the built up area in Phase # II of the said Housing Complex to be constructed in accordance with the building Plan to be sanctioned from the Amgachia Gram Panchayet and/or any other concerned. authority or authorities and the said 30% share of the built up area in Phase - II will be demarcated and separated by the both Parties herein after receipt of the sanctioned building Plan in Phase - II in habitable condition (Owners' Allocation) which further includes other spaces or areas comprised of the said Housing Complex in two Phases. It is clarified that the Owners' Allocation shall include proportionate undivided, impartible and indivisible share in the land, common areas, amenities and facilities made available in the said Housing Complex in two Phases such as paths, passages, stairways, electric meter rooms, pump room, underground reservoir, over head water tanks, water oumps and motors, drainage connections, sewerage connections and other faulities to be required for establishment, enjoyment, maintenance and management of the said Housing Complex and Author the Developer will pay the amount of Rs. 2,00,00,000/- (Rupees Two Crore) only as an refundable money to the Owners herein as follows :-
  - (a) Rs. 5,00,000/- (Rupees Five Lac) only has already been paid at the time of execution of a Memorandum of Understanding dated 16th day of December, 2017 made between the Parties herein.
  - (b) Rs. 45,00,000/- (Rupees Forty Five Lac) only at the time of execution and registration of this Development Agreement and Development Power of Attorney, whichever is later.

- (c) Rs. 1,00,00,000/- (Rupees One Crore) only will be paid at the time of commencement of foundation work of the Phase - I and after receipt of Demand Notice towards sanctioned of the building Plan in respect of Phase -Il of the said proposed Housing Complex.
- (d) The balance amount of Rs. 50,00,000/- (Rupees Fifty Lac) only will be paid at the time of commencement of foundation work of the Phase - II of the said proposed Housing Complex.
- Original Documents: All Original Title Deeds and other relevant documents in respect of the said entire Property shall be handed over by the Owners to the custody of the Developer at the time of execution of this Development Agreement and Development Power of Attorney who shall retain the same in part performance of this Development Agreement but the Developer shall not mortgage the said Original Title Deeds and other relevant documents of the said entire Property into any Bank and/or Financial Institution and/or any Person in any manner whatspever and the said Developer will be bound to reurn the said Original Title Deeds and other relevant documents to the Owners herein on proper receipt when it is required by the Owners for their own respective share for any purpose.

## 8. Developer's Consideration :

Ш

-//

Developer's Allocation : The Developer shall be fully and 8∘1⊩ completely entitled to get the balance 70% share of the built up area of the said proposed Housing Complex in two Phases comprised of the said entire Property after allocating the Owners areas as per Clause No. 7.1 stated above and other common areas comprising of the said Housing Complex and open spaces of the said entire Property (Developer's Allocation). It is clarified that the Developer's Allocation shall include proportionate undivided, impartible and indivisible share in the land: common areas, amenities and facilities made available in the said Housing Complex such as paths, passages, stairways, electric meter rooms, pump room, underground reservoir, over head water tanks, water pumps and motors, dramage connections, sewerage connections and other facilities to be required for establishment, enjoyment, maintenance and management of the said Housing Complex particularly mentioned and described in the Third Schedule hereunder written.

# 9. Powers and Authorities :

9.1. Development Power of Attorney: The Owners will be liable to grant to the Developer and/or its numinees a Development Power of Attorney for sanction of the Building Plan of Palise - II/Additional/Revised/Modified Plan/application for Completion Certificate for Phase - I & Phase - H from the Amgachia Gram Panchayet and/or other authorities and construction of the said Housing Complex in two Phases, booking and sale of the Developer's Allocation and all matters ancillary thereto.

- 9.2. Further Acts: Notwithstanding grant of the aforesaid Development Power of Attorney, the Owners do and each of them doth hereby undertake that they will execute, as and when necessary, further powers and authorities and all papers, documents, plans etc. for the purpose of development of the said entire Property.
- 10. Construction of the Housing Complex:

- V

- Construction of the Building: The Developer shall, at its own costs and without creating any financial or other liability on the Owners, construct, erect and complete the said Housing Complex in two Phases in accordance with the sanctioned building Plan for Phase I and another building Plan to be sanctioned for Phase II and as per the agreed specifications particularly mentioned and described in the Fourth Schedule hereunder written and as may be recommended by the Architect from time to time. The decision of the Architect regarding the quality of materials and workmanship shall be final and binding on the Parties. All costs, charges and expenses including Architect's less shall be discharged and paid by the Developer and the Owners will bear no responsibility in this context.
- 10.2. Construction Time: Subject to the Owners meeting all their obligations under this Agreement and force majeure, the Developer shall construct, complete and finish the said proposed Housing Complex in Phase I within 5 (five) years from the date registration of this Development Agreement and the Development Power of Augment and also completed the construction in Phase II of the said Housing Complex within 5 (five) years from the date of receipt of the sanctioned Building Plan from the Amgachia Gram Panchayet and/or any other concerned authority or authorities and/or after gelting peaceful vacant possession of the said entire Property whichever is later with a maximum extension period of 6 (six) months only.
- Sanctioned of the Building Plan in Phase II: The Owners become do and each of them doth hereby undertake to submit the proposed building Plan in Phase II and to obtain the same from the Amgachia Gram Panchayet and/or any other concerned authority or authorities at their own effort, cost and responsibility and the Owners further do hereby to receive the said sanctioned building Plan in Phase II within 15 days from the date of receipt of the said Demand Notice.
- 10:4. Utilities: The Developer shall at its own cost, install and erect the said Housing Complex with pumps, overhead reservoirs, temporary electric connections until permanent electric connections are obtained and sewerage connections, the prospective Purchasers (collectively Transferees) of the apartments/spaces in the said Housing Complex shall pay the deposits and other charges levied by the concerned electricity

authority. The Owners shall also pay the charges levied by the said concerned electricity authority after handing over the Owners' Allocation. Similarly, the Transferees and Owners shall bear proportionate costs and charges for generator, transformer, filter water plant etc. If required and which shall be paid to the Developer on demand.

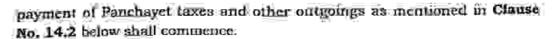
- 10.5. Building Materials: The Developer shall be authorized in the name of the Owners to apply for and obtain quotas, entitlements and other allocations for coment, steel bricks and other building materials and inputs and facilities allocable to the Owners and required for the construction of the said Housing Complex but in no circumstances the Owners shall be responsible for their price/value, storage and quality.
- 10.6. Temporary Connections: The Developer shall be authorized in the name of the Owners to apply for and obtain temporary connections of water, electricity and drainage/sewerage.
- 10.7. Modification: Any amendment or modification in the plan may be made or caused to be made by the Developer within the permissible limits of the Amgachia Gram Panchayet and/or any other concerned Ambority or Authorities' Rules provided however no alteration of modification shall be made in the Owners' Allocation without the consent of the Owners in writing.
- 10.8. No Obstruction: The Owners shall not do in a act, deed or thing whereby the Developer is obstructed or prevented from constructing and completing the said proposed Housing Complex.
- 11. Dealing with Units in the said Housing Complex :
- the Owners' Allocation: Subject to the provisions of Clause No. 7:1 above, the Owners shall be exclusively entitled to the Owners' Allocation and shall be entitled to transfer or otherwise deal with the Owners' Allocation in any manner the Owners deem appropriate without any right, claim or interest therein whatsoever of the Developer and the Developer shall not in any way interfere with or disturb the sale/transfer and quiet and peaceful possession of the Owners' Allocation. It is however understood that the dealings of the Owners with regard to the Owners' Allocation shall not in any manner faster or create any financial liabilities upon the Developer However, any transfer of any part of the Owners' Allocation shall be subject to the provisions of this Agreement and the Developer shall not in any way interfere with or disturb the sale/transfer and quiet and peaceful possession of the Owners' Allocation but subject to provisions of Clause No. 7:1 of this Agreement.
- Developer's Allocation: The Developer shall be exclusively entitled to the Developer's Allocation and shall be entitled to transfer or otherwise deal with the Developer's Allocation in any manner the Developer deems appropriate without any right, claim, or interest therein whatsoever of the Owners and the Owners shall but in any way unerfere with or distinct the sale/transfer and quiet and peaceful possession of the Developer's Allocation. It is however understood that the dealings of the Developer with regard to

:(1)

the Developer's Allocation shall not in any manner fasten or create any financial liabilities upon the Owners. However, any transfer of any part of the Developer's Allocation shall be subject to the provisions of this Agreement and the Owners shall not in any way interfere with or disturb the sale/transfer and quiet and peaceful possession of the Developer's Allocation but subject to provisions of Clause No. 8, I of this Agreement.

- 11.3. Transfer of Developer's Allocation: In consideration of the Developer constructing and handing over the Owners' Allocation to the Owners, the Owners shall execute the Deed or Deeds of Conveyance of the undivided share in the land in favour of the Transferees as be attributable to the Developer's Allocation in such parts as shall be required by the Developer. Such execution of Conveyances at the option of the Developer may be done by the Developer by exercising the powers and authorities granted under the Development Power of Attorney or by the Owners directly.
- 11.4. Cost of Transfer: The costs of such Conveyances including stamp duty and registration expenses and all other legal expenses shall be borne and paid by the Transferces.
- 11.5. Common Documentation: The Owners and the Developer shall adopt common format of documentation for transfer of the Units. The Common Portions, Common Restrictions and all other matters of common interest, shall be uniformly adopted in the documentation.
- Amgachia Gram Panchayet Taxes and Outgoings :
- 12.1. Relating to Period prior to sanction of Plan: All Panchayet rates, taxes and other outgoings of the land on which the Phase II of the said proposed Housing Complex will be constructed relating to the period prior to sanction of plan shall be borne, paid and discharged by the Owners only and in this regards the Developer shall have no liabilities in any manner whatsoever.
- Relating to Period After Sanction of Plan: As and from the date of sanction of the Plan, the Developer shall be liable for Panchayet rates, taxes and other outgoings in respect of the said entire Property or any part thereof ull such time the possession of the Owners Allocation is given to the Owners and possession of the Units are given to the Transferees, who shall, respectively, from the date of such possession, become liable and responsible for Panchayet rates and taxes and all other outgoings.
- Possession and Post Completion Maintenance;
- Notice of Completion: As soon as the said Housing Complex is completed (as certified by the Architect) the Developer shall give a written notice for the Owners requiring the Owners to take possession of the Owners' Allocation of part thereof and the Owners shall take possession within 30 (thirty) days from the date of such notice, failing which it shall be deemed that the Owners have taken possession, whether or not the Owners take physical possession and all habilities with (regard to

4



- Possession Date and Rates: On and from such date of taking physical possession or deemed possession as afore stated (Possession Date), the Owners shall be exclusively responsible for payment of all Panchayet rates and taxes and other outgoings and impositions whatsoever (collectively rates) payable in respect of the Owners' Allocation only provided however when such rates are applicable to the whole of the said entire Property/Housing Complex, the same shall be apportuned on pro-rate basis with reference to the total area of the said Housing Complex. The Transferees shall be responsible for payment of the rates in respect of the Developer's Allocation.
- 13.3. Punctual Payment and Mutual Indemnity: The Owners and the Transferees shall punctually and regularly pay the rates for their respective allocations to the concerned authorities and all parties shall keep each other indemnified against all claims, actions, demands, costs, charges, expenses and proceedings whatsoever directly or indirectly instituted against or suffered by or paid by any of them as the case may be, consequent upon a default by the other or others.
- Maintenance: The Developer shall frame a scheme for the management and administration of the said Housing Complex. The Owners hereby agree to abide by all the rules and regulations to be framed by the Developer and the Transferees (Association), which shall be in charge of such management of the affairs of the said Housing Complex.
- Maintenance Charge: For a period of 6 (Six) months from the possession date or till such time the Association is formed, whichever is earlier, the Developer shall manage and maintain the Common Portions of the said Housing Complex and forthwith on demand by the Developer, the Owners and/or transferees will be liable to pay to the Developer, the costs and service charges for such management and maintenance (Maintenance Charge). It is clarified that the Maintenance Charge shall include premium for the insurance of the said Housing Complex, water, electricity, sanitation and scavenging charges and also occasional repair and renewal charges for all common writing, pipes, electrical and mechanical equipment and other installations, appliances and equipments.
- 13.6. Failure to pay Maintenance Charge: If the Owners or any of the Transferees fail to pay the Maintenance Charge or any amount payable in respect of the Rates within 15 (Fifteen) days if demand in this behalf, the defaulter shall be liable to pay interest on the amount outstanding @ 1,50% (one and half percent) per month from the due date of payment till the payment is made and in addition, during the period of default, none of the common pervices shall be available to the defaulter.

## 4. Common Restrictions:

Ň

- 14.1. Applicable to Both: The Owners' Allocation and the Developer's Allocation in the said Housing Complex shall be subject to the same restrictions as are applicable to the Ownership building intended for common benefit of all occupiers of the said Housing Complex, which shall include the following:
- 14.1.1. No Illegal Activity: No Transferees/Co-Owners/Occupants of the said Housing Complex shall use or permit to be used their Units or any portion thereof for any commercial purpose or for carrying on any obnoxious, illegal and immoral trade or activity or for any purpose which may cause any mursance or hazard to the other occupiers of the said Housing Complex.
- 14.1.2 No Demolition: No Transferces/Co-Owners/Occupants of the said Housing Complex shall demolish or permit demolition of any wall or other structure in their respective Units or any portions, major or minor, without the written consent of the Developer and/or the Association.
- 14.1.3 No Transfer Without Compliance: Neither the Owners nor the Transferces shall transfer or permit transfer of their respective Units or any portions thereof unless all terms and conditions to be observed and/or performed and the proposed transferces give a written undertaking to the effect that such transferces shall remain bound by the terms and conditions of these presents and further that such transferces shall pay all and whatsoever shall be payable in relation to the concerned Unit or other spaces.
- 14.14. Compliance with Rules: The Owners and the Transferees shall abide by all laws, bye-laws, rules and regulations of the Government and local bodies and shall attend to answer and be responsible for any deviation, violation and/or breach of any of the said laws, bye-laws, rules and regulations
- 14.1.5. Interior Maintenance: The Owners and the Transferees shall keep the interior walls, sewers, drains, pipes, other fittings and fixtures, appurtenances, floor and ceiling etc. in each of their respective Units/other spaces in good working condition and repair and in particular so as not to cause any damage to the said Housing Complex or any other space or accommodations therein and shall keep the other occupiers of the said Housing Complex indemnified from and against the consequences of any breach.
- 14.1.6. Validity of Insurance: Neither the Owners not the Transferces shall do or cause of permit to be done any act or thing which may render you and voidable any insurance of the said Housing Complex or any part thereof and shall keep the other occupiers of the said Housing Complex harmless and indemnified from and against the consequences of any breach.

AND COMMENT SAME

- 14.1.7. No Obstruction of Common Portions: Neither the Owners nor the Transferees shall leave or keep any goods or other items for display or otherwise in the lobbies, staircases, corndors or at other places of common use and enjoyment in the said Housing Complex and no hindrance shall be caused in any manner in the free movement and use of the lobbies, staircase, corridors and other places for common use and enjoyment in the said Housing Complex.
- 14.1.8. Cleanliness: Neither the Owners nor the Transferees shall throw or accumulate any dirt, rubbish; waste or refuse or permit the same to be thrown or accumulated in or about the said Housing Comptex or in the compound, corridors or any other portion or portions of the said Housing Complex.
- 14.2. Right of Entry: For the purpose of enforcing the common restrictions and ancillary purposes and/or for the purpose of repairing, maintaining, rebuilding, cleaning, lightening and keeping in order and good condition any Common Portions and/or for any purpose of similar nature, the Owners and the Transferces shall permit the Developer/Association, with or without workmen, at all reasonable time, to enter into and upon the Owners' Allocation and the Transferces Units and every part thereof.
- Sharing of Allocation: As soon as the Building Plans of both Phases is sanctioned the Parties shall define ate and demarcate the respective shares on a photocopy of the sanctioned Plan. The Owner's Allocation shall be marked with RED, the Developer's Allocation shall be marked with BLUE and the Common Areas shall be marked with GREEN. Both the Parties shall sign and endorse the said demarcated photocopy of the Plans. The same procedure shall be followed for any amended or corrected Plans. Such Plan shall be an integral part of this Development Agreement and shall be conclusive proof of the respective allocations.
- 15. Owners' Obligations: The Owners do and each of them doth hereby covenant with the Developer as follows:
- No Obstruction in Dealing with Developer's Allocation: Not to do any act, deed or thing whereby the Developer may be prevented from selling and/or disposing of any part or portion of the Developer's Allocation.
- 15.2. No Obstruction in Construction: Not to cause any interference or hindrance in the construction of the said Housing Complex or any part thereof.
- 15.3. No Alteration of Structure: Not to demand or cause any alterations to be made in the sanctioned Plan and structure of any building, However, it is clarified that all costs and charges for any addition in the specifications made by the Developer at the request of the Owners shall be borne by the Owners.

- 15.4. No Dealing with the Property: Not to sell, let-out, grant lease, mortgage or otherwise and/or charge the said Property or any portions thereof without the consent in writing of the Developer.
- 15.5. Fulfilling Obligations: To sign and join all and every deeds, documents and papers which are required for the development of the said Property and/or sale of the Developer's Allocation
- 15.6. Marketable Title: The Owners have a clear and marketable title to the said Property and every part thereof.
- 15.7. Boundary Wall: Boundary wall will be erected or constructed by the Developer around the said entire Property alongwith an Iron Gate at its own cost.
- 15.8. Conversion: Conversion of the nature and character of the sali land into Bastulor commercial use within the said Housing Complex in the record of rights of the concerned B.L. & L.R. Office and/or other appropriate authority will also be made by the Owners at their own costs, expenses and responsibility.
- 6. Developer's Obligations:
- Time of Completion: The Developer hereby agrees and covenants with the Owners that subject to the Owners meeting all their obligations including those mentioned in the various sub-clauses of Clause No. 16 above and subject further to Force Majeure. (defined below) and reasons beyond the control of the Developer, the Developer shall construct, complete and finish the said proposed Housing Complex in Phase.—I within 5 (five) years from the date registration of this Development Agreement and the Development Power of Attorney and also completed the construction in Phase—II of the said Housing Complex within 5 (five) years from the date of receipt of the sanctioned Building Plan from the Amgachia Gram Panchayet and/or any other concerned authority or authorities and/or after getting peaceful vacant possession of the said entire Property whichever is later with a maximum extension period of 6 (six) months (stipulated period) only.
- Completion Certificate: The Developer shall be hable to apply for and obtain Completion/Occupancy Certificate on completion of construction of the said Housing Complex, as be deemed expedient by the Developer. Be it also noted that, during taking the Completion/Occupancy Certificate if the Amgachia Gram Panchayet or any authority imposes any Additional Development Charge or other charge; then the Owners and the Developer both will pay it in their respective ratio.
- 16.3. Possession Certificate :- The Developer will be responsible to handover the Possession Certificate of the Owners' Allocation to the Owners herein simultaneously upon handing over the Owners' Allocation to the Owners herein.
- 16.4. No Violation of Law: The Developer hereby agrees and covenants with the Owners not to violate or contravene any of the provisions of the rules applicable to construction of the sand Housing Complex.

16.5. No Obstruction in Dealing with Owners' Allocation: The Developer hereby agrees and covenants with the Owners not to do any act, deed or thing whereby the Owners are prevented from enjoying, selling, assigning and/or disposing of any part or portion of the Owners' Allocation.

### 17 Owners' Indemnity:

- 17.1. Title: The Owners shall always be responsible for giving good and marketable title to the Developer and the Transferees and the Owners do and each of them doth hereby undemnify and agree to keep indemnified the Developer and the Transferees in this regard.
- 17.2. Developer's Allocation: The Owners hereby undertake that the Developer shall always be cutilled to the Developer's Allocation and shall enjoy the same without any interference or disturbances by the Owners and to this effect the Owners do and each of them doth hereby indemnify and agree to keep indemnified the Developer herein.

## 18. Developer's Indemnity :

18.1. Third Party Claims: The Developer hereby undertakes to keep the Owners indemnified against all Third Party claims and actions, suits, costs and proceedings arising out of any act of omission or commission on the part of the Developer in relation to the construction of the said entire Complex and/or for any defect therein or development of the said entire Property.

#### 19. Miscellaneous:

- 19.1. No Partnership: The Owners and the Developer have entered into this Agreement purely as a contract basis and nothing contained herein shall be deemed to be or construed as a partnership between the Parties in any manner nor shall the Parties constitute an association of persons.
- 19.2. Additional Authority: It is understood that from time to time to facilitate the uninterrupted construction of the said Housing Complex by the Developer, various deeds, matters and things not berem specified may be required to be done by the Developer and for which the Developer may need authority of the Owners. Further, various applications and other documents may be required to be signed or made by the Owners relating to which specific provisions may not have been mentioned herein. The Owners hereby undertake to do all such acts, deeds, matters and things and execute any such additional power of attorney and/or authorization as may be required by the Developer for the purpose and the Owners also undertake to sign and execute all additional applications and other documents, at the costs and expenses of the Developer provided that all such acts, deeds matters and things do not in any way infringe on the rights of the Owners and/or go against the spirit of this Agreement.
- 19.3. Further Acts: The Parties will do all further acts, deeds and things as may be necessary to give complete and meaningful effect to this Agreement.

Sales Tax or any other taxes in respect of the Developer's Allocation and the Developer shall be liable to make payment of the same and keep the Owners indemnified against all actions, suits, proceedings, costs, charges and expenses in respect thereof. Similarly the Developer shall not be liable for any Income Tax, Wealth Tax, Sales Tax or any other taxes in respect of the Owners' Allocation and the Owners shall be liable to make payment of the same and keep the Developer indemnified against all actions, suits, proceedings, costs, charges and expenses in respect thereof. But be it noted and cleared, that, as per prevailing law, the Owners are bound to pay the GST applicable, in respect of the Owners' Allocation just after execution of this Development Agreement to the Developer if the Owners next any delay for paying it to the Developer then the Owners will be completely liable for the interest, penalty or any further proceedings.

### 20. Defaults:

- 20.1. Of Developer in the event of the Developer fails and/or neglects to perform any of its obligations under this Agreement, the Owners shall be entitled to all losses and damages suffered by the Owners for such non-performance of the Developer and for that the Developer will have to compensate all losses and damages to the Owners herein.
- 20.2. Of Owners: in the event of the Owners fail and/or neglect to perform any of their obligations under this Agreement, the Developer shall be entitled to all losses and damages suffered by the Developer for such non-performance of the Owners.
- 20.3. Extra Floor/Construction: If the Developer creets any extra Floor and/or construction on and upon the roof of the [G+IV] storied buildings in Phase-I and in Phase-II to be constructed in accordance with the building Plan to be sanctioned by the Amgachia Gram Panchayet and/or any other concerned authority or authorities then and on that event the Owners and the Developer both will be hable to bear all costs, charges and expenses of the Amgachia Gram Panchayet or any other authority proportionately at their ratio and to get the said extra storey or storeys at the said ratio that is 30% share of the Owners and 70% share of the Developer

## 21. Force Majeure:

- 21.1 Meaning of: Force Majeure shall mean rain, flood, earthquake, riot, war, storm, tempest, civil commotion, strike, decision of authority and/or any other event beyond the control of the Parties (Force Majeure).
- 21.2. No Liability: The Parties hereto shall not be considered to be liable for any obligation because to the extent that the performance of such obligation is prevented by the existence of Force Majeure and the performance of such obligation shall be suspended during the duration of Force Majeure.

22. Assignment: The Developer shall have exclusive power to assign its every right, title and interest in respect of the said Property to be created under this Development Agreement to any Third Party on any terms, conditions and considerations without consent of the Owners herein.

#### 23. Arbitration:

- 23.1. Arbitral Tribunal: Disputes arising out of this Agreement shall be referred to the sole arbitration of such person as be mutually decided (Sole Arbitrator) and failing such mutuality, to a Tribunal comprising of 3 (three) persons, 1 (one) appointed by the Owners, 1 (one) appointed by the Developer and the third by the first two appointees (collectively Arbitral Tribunal), being a reference within the meaning of the Arbitration And Conciliation Act, 1996.
- 232. Mechanism and Procedure: Language, procedure and type of award (speaking or non speaking) shall be decided by the Sole Arbitrator/Arbitral Tribunal. The venue shall be at Kolkata. The directions/award of the Sole Arbitrator/Arbitral Tribunal shall be final and binding on the Parties.

#### 24. Jurisdiction:

24.1. District Judge: In connection with the aforesaid arbitration proceedings, only the District Judge having territorial jurisdiction over the said Property shall have the right to receive, entertain, try and determine all actions and proceedings.

### Name of the Housing Complex:

25.1. The name of the said proposed Housing Complex will be christened by the Developer herein only at its sole discretion.

### THE FIRST SCHEDULE PART - 1 ABOVE REFERRED TO (THE SAID MOTHER LAND)

ALL THAT piece or parcel of the plots of bastu and sall land containing by estimation a total area of 352 Decimals be the same a little more or less including all easement rights and appurtenances thereto lying situate at Mouza -Amgachia, J. L. No. 93, R. S. No. 326, Touzi Nos. 85, 87 & 94, Pargana - Magura, comprised in R. S. & L. R. Dag Nos. 659 (bastu land measuring an area of 26.40 Decimals for commercial use and sali land measuring an area of 22 10 Decimals), 665 (bastu land measuring an area of 45 Decimals for commercial use and sali land measuring an area of 87 50 Decimals), 664 (bastu land measuring an area of 45 Decimals for commercial use), 660 (bastu land measuring an area of 09 Decimals and sali land measuring an area of 33 Decimals, 667 (bastu land measuring an area of 24 Decimals), 668 (bastu land measuring an area of 24 Decimals) & 670 (baste land measuring an area of 36 Decimals) appertaining to R. S. Khatian Nos. 442, 1071, 295, 297, 378, 1070 & 1009 corresponding to L. R. Khatian Nos. 9378, 11056, 10670 & 10664 under the Police Station of Bishnupur within the limits of Amgachia Gram Panchayet, Additional District Sub-Registration Office at Bishnupur in the District of South 24 Parganas.

91.60

# THE FIRST SCHEDULE PART - II ABOVE REFERRED TO (THE SAID ENTIRE PROPERTY TO BE DEVELOPED)

ALL THAT piece or parcel of the plots of bastu and sali land containing by estimation a total area of 307.90 Decimals be the same a little more or less being the part or portion of the said Mother Land measuring an area of 352 Decimals including all easument rights and appurtenances thereto lying situate at Mouza -Amgachia, J. L. No. 93, R. S. No. 326, Touzi Nos, 85, 87 & 94; Pargana - Magura, comprised in R. S. & L. R. Dag Nos. 659 (bastu land measuring an area of 26.40 Decimals for commercial use), 665 (bastu land measuring an area of 45 Decimals for commercial use and sali land measuring an area of 87.50 Decimals), 664 (bastu land measuring an area of 45 Decimals for commercial use), 660 (bastu land measuring an area of 09 Decimals and sali land measuring an area of 11 Decimals out of 33 Decimals), 667 (bastu land measuring un area of 24 Decimals), 668 (bastu land measuring an area of 24 Decimals) & 670 (bastu land measuring an area of 36 Decimals) appertaining to R. S. Khatian Nos. 442, 1071, 295, 297, 378, 1070 & 1009 corresponding to L. R. Khatian Nos. 9378, 11056, 10670 & 10664 under the Police Station of Bishnupur within the limits of Amgachia Gram Panchayet, Additional District Sub-Registration Office at Bislmupur in the District of South 24 Parganas and the said Entire Property is more clearly delineated with RED border line in the sketch Map or Plan annexed hereto and butted and bounded in the manner as follows:-

ON THE NORTH : By part of R. S. & L. R. Dag Nos. 664 and Canal

and 20 ft wide common passage.

ON THE SOUTH : By part of R S & L. R. Dag Nos 670, 659 & other Dags;

ON THE EAST : By part of R S & L. R. Dag Nos. 665, 667, 668 & 659;

ON THE WEST : By 30 H, wide common passage & other Dags.

## THE FIRST SCHEDULE PART - III ABOVE REFERRED TO (THE SAID PHASE - I OR FIRST PHASE)

ALL THAT piece or parcel of a plot of bastu land centaining by estimation an area of 26.40 Decimals be the same a little more or less including all easement rights and appurtenances thereto lying situate at Mouza - Amgachia, J. I. No 93, R. S. No. 326. Touzi Nos. 85, 87 & 94. Pargana - Magura, comprised in R. S. & L. R. Dag No. 659 appertaining to R. S. Khatian No. 442 corresponding to L. R. Khatian No. 9378 under the Police Station of Bishnupur within the limits of Amgachia Gram Fanchayet. Additional District Sub-Registration Office at Bishnupur in the District of South 24 Parganas and butted and bounded in the manner as follows:-

ON THE NORTH : By 20'ft, wide common passage,

ON THE SOUTH By part of R. S. & L. R. Dag No. 659.

ON THE EAST : By part of R. S. & L. R. Dag No. 559;

ON THE WEST . By other Dags

## THE FIRST SCHEDULE PART - IV ABOVE REFERRED TO (THE SAID PHASE - II OR SECOND PHASE)

all that piece or parcel of the plots of bastu and sali tand containing by estimation a total area of 281.50 Decimals be the same a little more or less including all easement rights and appurtenances thereto lying situate at Mouza. Amgachia, J. L. No. 93, R. S. No. 326, Touzi Nos. 65, 87 & 94, Pargana. Magura, comprised in R. S. & L. R. Dag Nos. 665 (bastu land measuring an area of 45 Decimals for commercial use and sali land measuring an area of 87.50 Decimals). 664 (bastu land measuring an area of 45 Decimals for commercial use). 660 (bastu land measuring an area of 09 Decimals and sali land measuring an area of 11 Decimals). 667 (bastu land measuring an area of 24 Decimals). 668 (bastu land measuring an area of 24 Decimals) and reason of 36 Decimals) appertaining to R. S. Khatian Nos. 442, 1071, 295, 297, 1070 & 1009 corresponding to L. R. Khatian Nos. 11056, 10670 & 10664 under the Police Station of Bishnopur within the limits of Amgachia Gram Panchayet, Additional District Sub-Registration Office at Bishnopur in the District of South 24 Parganas and butted and bounded in the manner as follows:

ON THE NORTH : By part of R. S. & L. R. Dag Nos. 664 and Canal;

ON THE SOUTH : By part of R. S. & L. R. Dag No. 670 & other Dags;

ON THE EAST : By part of R. S. & L. R. Dag Nos. 665, 667 & 668;

on the west : By 30° ft, wide common passage & other Dags.

### THE SECOND SCHEDULE ABOVE REFERRED TO [THE OWNERS' ALLOCATION]

The Developer shall, at its own costs and expenses, construct, linish, complete and dehver to the Owners, undisputed possession of 30% share of the built up area which includes entire Third Floor, Two Flats being Nos. B & F having a built up area of 792 Sq.ft. each more or less on the Fourth Floor and six Car Parking Spaces being Nos. C7, C8, C9, C10, C11 & C12 on the Ground Floor as per drawing of the said proposed Housing Complex in Phase - I and it is further agreed by the Developer to allocate the 30% share of the built up area in Phase - II of the said Housing Complex to be constructed in accordance with the building Plan to be sanctioned from the Amgachia Gram Panchayet and/or any other concerned authority or authorities and the said 30% share of the built up area in Phase - II will be demarcated and separated by the both Parties herein after receipt of the sanctioned building Plan in Phase - II in habitable condition (Owners' Allocation) which further includes other spaces or areas comprised of the said Housing Complex in two Phases. It is clarified that the Owners' Allocation shall include proportionate undivided, impartible and indivisible share in the land, common areas, amenities and facilities made available in the said Housing Complex in two Phases such as paths, passages, stanways, electric meter rooms, pump room, underground reservoir, over head water tanks, water pumps and motors, drainage connections, sewerage connectants and other facilities to be required for establishment, enjoyment, maintenance and management of the said Housing

Complex and further the Developer will pay the amount of Rs. 2,00,00,000/- (Rupees Two Crore) only as an refundable money to the Owners herein as follows:

- (a) Rs. 5,00,000/- (Rupees Five Lac) only has already been paid at the time of execution of a Memorandium of Understanding dated 16th day of December, 2017 made between the Parties herein.
- (b) Rs. 45,00,000/- (Rupees Forty Five Lac) only at the time of execution and registration of this Development Agreement and Development Power of Attorney, winchever is later.
- [c] Rs. 1,00,00,000/- (Rupees One Crore) only will be paid at the time of commencement of foundation work of the Phase - I and after receipt of Demand Notice towards sanctioned of the building Plan in respect of Phase -II of the said proposed Housing Complex.
- (d) The balance amount of Rs. 50,00,000/- (Rupees Fifty Lac) only will be paid at the time of commencement of foundation work of the Phase - U of the said proposed Housing Complex.

#### THE THIRD SCHEDULE ABOVE REFERRED TO (THE DEVELOPER'S ALLOCATION)

The Developer shall be fully and completely entitled to get the balance 70% share of the built up area of the said proposed Housing Complex in two Phases comprised of the said entire Property after allocating the Owners' areas as per Clause No. 7.1 stated above and other common areas comprising of the said Housing Complex and open spaces of the said entire Property (Developer's Allocation). It is clarified that the Developer's Allocation shall include proportionate undivided, impartible and inclusible share in the land, common areas, amenities and facilities made available in the said Housing Complex such as paths, passages, stairways, electric meter rooms, pump room, underground reservoir, over head water tanks, water pumps and motors, drainage connections, sewerage connections and other facilities to be required for establishment, emoyment, maintenance and management of the said Housing Complex.

## THE FOURTH SCHEDULE ABOVE REFERRED TO (SPECIFICATION OF THE BUILDINGS COMPRISED IN THE HOUSING COMPLEX)

The construction/development shall be carried out as per the following specification:-

#### BRICK WORK:

200 mm thick first class brick work in 1.6 cement sand mortar in external wall, 125 mm thick first class work in 1.4 cement sand mortar in flat partition wall and 75 mm thick first class brick work 1.4 cement sand mortar with H.B netting in internal walls.

#### PLASTERING:

20mm thick cement plaster (1:4) to external wall, 15 mm thick cement plaster (1:6) to internal wall and 10mm thick cement plaster (1:4) to ceiling, beam etc.

### WALL FINISH & PAINTING:

External walls to be painted with weather coal paint inner walls including verandah shall be provided with POP in the wall and ceiling. The Staircase shall be provided with POP and finished with paint. Wall & Ceiling of car parking area will be finish white cement base paint.

#### FLOORING SKIRTING & DADO:

2X2 Vitrified Tiles will be Provided in Bed Rooms, Verandah. Drawing cum dining hall. Staircases service space will be provided with marble chowka. Covered car parking area will be provided with neat cement. The Toilet floors area to be water tight and to be provided with nonskid tiles of reputed make.

#### KITCHEN:

Kitchen will be provided with 20" wade Black Granite laying over black Stone as counter. There will be 2" high glazed tile dado of standard make above cooking counter. One steel sink together with a tap above the sink and tap below the sink will be provided. Flooring will be with 12"x12" nonskid tiles.

#### TOILETS:

1 No. European style commode with PVC cistern and plastic seat cover, Basin with pillar cock overhead shower, I No. 2 in I mixture, 1 No. Bib Cock near commode: All porcelain littings will be of white in colour, Glaze tiles of standard make will be provided up to up to Door Top.

#### STAIRCASE:

Staircase will be provided with windows for ventilation. Grill Stair railing will be provided as per design of Architect with handle. Lift Faca will be made of tiles...

#### ELECTRICALS:

- Separate meters for each flat (Flat owners will pay meter installation charges and other expenses)
- All electrical wiring will copper wiring and concealed in PVC conduits:
- All switches will be of semi modular type switches
- Bed room: 2 lights point, 1 nos 5 amp 5 pm plug points, t fan point.
- Drawing and dining Hall. 2 light points lans point, 2 nos 5 amp 5 pm plug points, I no 15 amp plug, 1 no, cable point.
- Toilets: I nos, light points. I no. 15 amp 5 pm plug point. I no. exhaust fan
  point.
- g) Kitchen: 2 nos light points, 2 no. 5 amp plug point, 1 no. 15 amp plug points.
- hi Verandah: I no light point. I no. 5 amp plug point.
- Car parking Area- Adequate light point.
- Boundary wall: I no. light point at every on length of the Boundary wall.
- Roof 4 nos light points and 2 nos. 5 nmp. Plug points will be provided.
- I) Conduit wirings with fireproof [Havels/finolex] Wire of required diameter will be provided.
- m) M.C.B will be provided as per requirements.

- nl isolators/ main switches will be provided as per requirement.
- o) One calling bell point & light point at main door of each flat.

#### SANITARY PLUMBING:

All supply lines inside the flat will be concealed with CPVC Pipes, littings.

UPVC Pipe will be used for outer water lines.

Outside soil, waste and rainwater line will be of PVC Pipe.

1 No. basin will be fitted at the dining area.

Septic tank will be constructed as per requirement.

#### ROOF:

Proper chemical treatment will be done over the roof surface for waterproofing which will be covered by IPS. The roof will be guarded on all sides with 3'-6" high parapet wall.

#### MAIN GATE:

Main Gate constructed of Hollow M.S. Sections and painted with synthesic enamel paint will be provided at the front part of the boundary wall as per design given by Architect/Engineer in charge.

#### DOORS:

- Main Entrance Door. Teak pasting flush door with 3 No. hinges, 1 No. tower bolt, wooden frame will be provided for main door.
- 21 Inside Doors: Flush door (3 lmm thick) with wooden primer paint and 1 nos tower will be provided.
- 3) Toilet Doors: PVC Door with frame of standard make.

#### WINDOWS:

Sliding windows built of Anothzed Rolled Aluminum Sections with Glass of 3mm thickness will be provided. Toilet windows will be provided with M.S. uphanged windows with glass & guard bar.

#### M.S. GRILLS:

Grills will be provided on all the windows and painted with synthetic enamel paint.

#### LIFT:

Manual passenger lift of reputed brand with well interior of 4 person capacity to be provided as per requirement.

#### 26. Execution and Delivery:

IN WITNESS WHEREOF the Parties herein have set and subscribed their respective hands and seals on the day, month and year first above written.

### SIGNED, SEALED AND DELIVERED

by the Owners at Kolkata in the presence of: -

IKalipada a Naman

2. Bontadid Sankar, Law Cleak. 143. Sunya Sen Nagan Kal-74 JOYOTU LAND DEVELOPMENT PVT. LTD.

Henous woul.

किला था। त्यका

y

Signature of the Owners

SIGNED, SEALED AND DELIVERED

by the Developer at Kolkata in the presence of:

1. Kapitaga Charan

2. Prilesh Mondad 3591, Panchasantolahang Kalladi 20039.

Soumer Make.

Directo.

Signature of the Developer

#### RECEIPT

RECEIVED of and from the within named Developer the within mentioned sum of Rs. 50,00,000/- (Rupees Fifty Lac) only as a part payment of the total consideration money under this Development Agreement as per Memo of Consideration given hereunder:-

#### MEMO OF CONSIDERATION

 By Cheque No. 000316 dated 16.12.2017, drawn on HDPC Bank, Lake Town Branch.

Rs. 50,000/-

(2) By Cheque No. 000317 dated 16. 12.2017, drawn on HDFO Bank, Lake Town Branch.

Rs. 50,000/-

13) By Cheque No. 000318 dated 16.12.2017 drawn on HDFC Bank, Lake Town Branch.

Rs. 4,00,000/-

(4) By Manager's Cheque No. 015332 dated 13.03.2018, drawn on HDFC Bank, Lake Town Branch in favour of the Owner No. 3 1 herein namely M/s. Joyotti Land Development Private Limited.

Rs. 15,00,000/

(5) By Manager's Cheque No. 015331 dated 13.03.2018, drawn on HDFC Bank, Lake Town Branch in favour of the Owner No. 3.2 herein namely Sri Nanda Gopal Adhikari.

Rs. 10,00,000/-

(6) By Manager's Cheque No. 015330 dated 13.03.2018, drawn on HDFC Bank, Lake Town Branch in favour of the Owner No. 3.3 herein namely Sri Hemanta Nandi.

Rs. 10,00,000/-

(7) By Manager's Cheque No. 015329 dated 13:03:2018, drawn on HDFC Bank, Lake Town Branch in layour of the Owner No. 3-4 herein namely Smt. Sikha bera.

Rs. 10,00,000/-

Total :-

Rs. 50,00,0007-

### (Rupees Fifty Lac Only)

#### WITNESSES

1. K alipada Charm

2. Didest Man Lot

JOYOTU LAND DEVELOPMENT PVT. LYD.

ALCAL B

Marriale France

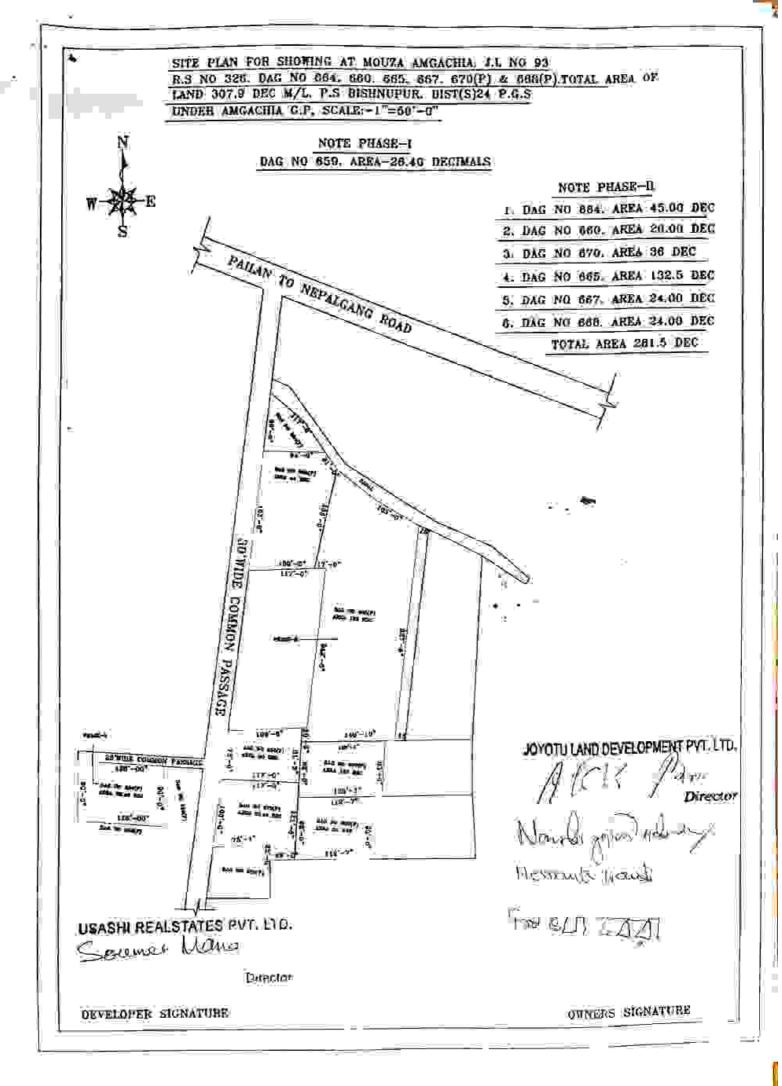
পিল © ১০ বিশ্বা

Signature of the Owners

Drafted by : -

Malipata Charay

(Kalipada Charan),
Advocate,
Erl. No. WB/881/86,
1171, Purba Sinthee Road,
(Fakir Ghosh Place),
Sagarika Apartment,
Flat No. 2, Dum Dum,
Kolkata - 700 030,
[Sealdah Court).



## Major Information of the Dead

Deed No.	J-1604-01579/2018	Date of Registration 1 15/03/2018		
Query Nov(Xesu)	1604-0000412803/2018	office where deed is registered.		
Query Date	13/03/2018 11:47:54 AM	D.S.R IV SOUTH 24-PARGANAS, District: South 24-Parganas		
Applicant Name, Address Kalipada Charan 1171, Purba Sirithee Road, Thana Dum Dum, District North 24 Parganas, WEST BENGAL, PIN - 700030, Mobile No. 9831263617, Status, Advocate				
transambini i Taran Kara		Additional Transaction		
[0110] Sale, Development A agreement	greement or Construction	[4305] Other than immovable Property, Declaration [No of Declaration 2], [4311] Other than immovable Property Receipt [Rs   50,00,000/-]		
	大型,其中1912年1922年1922年1922年1922年1922年1922年1922	Marken Value (11 - 22 - 11 - 12 - 12 - 12 - 12 - 12		
Rs. 9/-		Rs 18,62,17,920/-		
dampanty Davisio) 🔻 🔀		Mil Registration Fee Part		
Rs 75,0217- (Article:48(g))		Rs 50,053/- (Article E, E, B, M(b), H)		
(emarks				

### Land Details:

ALL PROPERTY OF THE PROPERTY O

District South 24-Pergenas, P.S.-Bishnupur, Gram Panchayat: AMGACHHIA, Mouza, Amgachhia

Sc	n Plot I	Khatian Number	Proposed	Use ROR		SetForth Value (In Rs.)	Market Value (in Rs.)	Other Details
l'l≘1	RS-559	RS-442	Commerci ai		26 4 Oec	1/4		- Welft of Approach Road 30 Ft Adjacant to Metal Road
12	RS-665	RS-1071	Commerci al	Commen cial	NS Delc	7/=	2.72計6,000/。	Midth of Approach Road 30 Ft Adjacent to Metal Road
1.3	RS-665	RS-1071	Commerci al	Sháil	37.5 Dec	10-	\$,29,20,000/-	Walls of Approach Road, 30 Ft., Adjacent to Metal Road.
L4	RS-654	RS-295	Commerci जो	Commer cial	45 Dec	1/2	2.72,16,0004	Width of Approach Rosa: 30 Ft Adjacem to Metal Road
<u>L</u> 5	RS-660	HS-297	Commerci al	Basin	ā Dec	17:	54,43,200/-	Width of Approach Road, 30 Ft Adjacent to Metal Road
L6	RS-660		Commete al	Shall	1.1 Đec∷	14:		Widili of Approacti Rose 30 Ft Adjacem to Metal Rose
Ū,	R\$-667	Municipal Control of the Control of	Commerci și	Bastu	24 Dec	<i>1}</i> ∉		Width of Approach Road 30 Ft Adjacent to Metal Road

Major information of the Deed = 1 1604-01579/2018-15/03/2018

#### Identifier Details :

<b>对语言的最大会社的</b>	Name & address	
and the second of the second		

Shri BISWAJIT SARKAR Son of Shri Belaram Sarkar

143, Surya Sen Nagar, P.D.-Molijneel, P.S.-Dum Dum, District-North 24-Parganas, West Bengal, India, P.N.-700074 Sex, Male, By Caste, Hindu, Occupation, Law Clerk, Cilizen of, India, . Identifier DI Snr. NANDA GOPAL ADHIKARI, Snr. HEMANTA NANDI, Smr. SIKHA BERA, Shri ALOK BURMAN, Shri SOUMEN MANA

Biominit Surkar

15/03/2018

SI.No	From	To. with area (Name-Area)			
1	JOYOTU LAND DEVELOPMENT PRIVATE LIMITED	USASHI REALSTATES PRIVATE LIMITED-6.6 Dec			
2	Shri NANDA GOPAL ADHIKARI	USASHI REALSTATES PRIVATE LIMITED-6.6 Dec			
3	Shu HEMANTA NANDI	LISASHI REALSTATES PRIVATE LIMITED-5 8 Dec			
4	Smi Sikha Bera	USASHI REALSTATES PRIVATE LIMITED & B Dec.			
Trans	er of property for L2.	TO THE WORK TO THE CACHE SKELLE. SO THE MENT OF THE PARTY			
	From	To, with area (Name-Area)			
X.	DEVELOPMENT PRIVATE LIMITED	USASHI REALSTATES PRIVATE LIMITED-11:25 Dec			
2	Shi NANDA GOPAL ADHIKARI	USASHI REALSTATES PRIVATE LIMITED-11-25 Dec			
3	Shri HEMANTA NANDI	USASHI REALSTATES PRIVATE LIMITED-11 25 Dec			
Δ	Smi SIKHA BERA	USASHI REALSTATES PRIVATE LIMITED-11.25 Det			
Trans	fer of property for L3				
	From	To: with area (Name-Area)			
1	JOYOTU LAND DEVELOPMENT PRIVATE LIMITED	USASHI REALSTATES PRIVATE LIMITEO-21 875 Dec			
2	Shri NANDA GOPAL ADHIKARI	USASHI REALSTATES PRIVATE LIMITED-21 075 Dec			
3	SHI HEMANTA NANDI	USASHI REALSTATES PRIVATE LIMITED-21,875 Dec			
4	SIMI SIKHA BERA	DSASHITEALSTATES PRIVATE LIMITED 21 875 Dec			
Trans	fer of property for L4	7. III			
SLNo	From	To, with area (Name-Area)			
1	JOYOTU LAND DEVELOPMENT PRIMATE LIMITED	USASHI REACSTATES PRIVATE LIMITED 11 25 Dec			
2	SIIII NANDA SOPAL ALIHIKARI	USASHI REALSTATES PRIVATE LIMITED: 11 25 Dec			
3	Shri FIEMANTA NANDI	USASHI REALSTATES PRIVATE LIMITED-11 25 Dec			
	SMLSIKHA BERA	USASHI REALSTATES PRIVATE LIMITED-11 25 Dec			

Major Information of the Deed - 1-1604-01579/2018-15/03/2018

1-1-XMM2	(et of property (et L5)	
	From	To. with area (Name-Area)
1	JOYOTU LAND DEVELOPMENT PRIVATE LIMITED	USASHI REALSTATES PRIVATE LIMITED-2.25 Dec
2	Shri NANDA GORAL ADHIKARI	USASHI REALSTATES PRIVATE LIMITED-2.25 Dec
3	Shri HEMANTA NANDI	USASHI REALSTATES PRIVATE LIMITED-2.25 Dec
4	SMI SIKHA BERA	USASHI REALSTATES PRIVATE LIMITED-2:25 Dec
Trans	len of property tor 16	
SI,No	From	To, with area (Name-Area)
1	JOYOTU LAND DEVELOPMENT PRIVATE LIMITED	USASHI REALSTATES PRIVATE LIMITED-2.75 Dec
2	Shii NANDA GOPAL ADHIKARI	DSASHI REALSTATES PRIVATE LIMITED 2.75 Dec
3	Shri HEMANTA NANDI	USASHI REALSTATES PRIVATE LIMITED 2.75 Dec
4	Smt SIKHA BERA	USASHI REALSTATES PRIVATE LIMITED-2 75 Dec
Jirans	fer of property for £7	
SINo	From	To: with area (Name-Area)
1	JOYOTU LAND DEVELORMENT PRIVATE LIMITED	USASHI REALSTATES PRIVATE LIMITED 6 Dec
2	SITI NANDA GOPAL ADHIKARI	USASHI REALSTATES PRIVATE LIMITED-8 Oec-
3	Shri HEMANTA NANDI	USASHI REALS LATES PRIVATE LIMITED 6 Dec
4	Smi Sikha EERA	USASHI REALSTATES PRIVATE LIMITED 6 Dec
Trans	er of property for L8	
SI.No	From	To, with area (Name-Area)
10	JOYOTU LAND DEVELOPMENT PRIVATE LIMITED	USASHI REALSTATES PRIVATE LIMITED-6 Dec
2	Shi NANDA GOPAL ADHIKARI	USASHI REALSTATES PRIVATE LIMITED-6 Dec
3	SITTI HEMANTA NANDI	USASHI REALSTATES PRIVATE LIMITED-6 Dec
4	Smt SIRHA BERA	USASHI REALSTATES PRIVATE LIMITED 5 Dec
Transi	er of property for L9	
SI,No	NO. OF THE OWNER, NAME AND ADDRESS OF THE OWNER, NAME AND ADDRESS OF THE OWNER, NAME AND ADDRESS OF THE OWNER,	To. with area (Name Area)
1,	JOYOTU LAND DEVELOPMENT PRIVATE LIMITED	USASHI REALSTATES PRIVATE LIMITED 9 Dec
7	Shri NANDA GOPAL ADHIKARI	USASHI REALSTATES PRIVATE LIMITED 9 Des
11	13/27/11/3/11/19/23/11/14	
3	Shi HEMANTA NANDI	USASHI REALSTATES PRIVATE LIMITED 9 Dec

Major information of the Deed ~ i-1604-01579/2018-15/03/2018

- IENWARK WILL

## Endorsement For Deed Number: 1 - 160401579 / 2018

# Certificate of Admissibility (Rule 48 W.B. Registration Rules (962)

Admissible under rule 21 of West Bengal Registration Rule, 1952 duty stamped under schedule 1A, Anicle number 48 (g) of Indian Stamp Act 1899

## Presentation under Seption 52 & Rule 22A(3) 46(1) W.B. Registration Rules 1962)

Presented for registration at 12:45 h/s on 15:03-2019, at the Office of the D.S.R. - IV SOUTH 24-PARGANAS by Simi SOUMEN MANA...

### Certificate of Market Vallet (WB/RUV) rules of 2001)

Certified that the market value of this properly which is the subject matter of the deed has been assessed at Rs 18,62,17,920/-

## Admission of Execution ( Under Section 58; W.B. Registration Rules, 1962 )

Execution is admitted on 15/03/2018 by 1. Shri NANDA GOPAL ADHIKARI, Son of Shri Nabadip Adhikari, 71/1, Sanapur Main Road, P.O. Behala, Thana Behala, South 24 Parganas WEST BENGAL India PIN - 700/038; by caste Hindu, by Profession Business, Z. Shri HEMANTA NANDII, Son of Late Brudev Nandi, 35/1, Pancharantala Lane., P.O. Behala, Thana: Behala, South 24-Parganas, WEST BENGAL, India, PIN - 700/038, by caste Hindu, by Profession Business, 3. Sml SIKHA BERA, Daughler of Late Bechuram Bera, Village - Katakhali, P.O. Fatehpur, Thana, Falla, South 24-Parganas, WEST BENGAL, India, PIN - 743503; by caste Hindu, by Profession House wife

Indelffied by Shill BISWAJIT SARKAR.... Sen of Shill Balaram Sarkar, 143, Surya Sen Nagar, P.O. Mollineer, Thisna: Dum Dum, North 24-Perganas, WEST BENGAL, India, PIN -700076 by caste Hindu, by profession Law Clerk

## Admission of Execution (Under Section 58, W.B. Registration Rules, 1962). [Representative]

Execulion is admitted on 15-03-2018 by Shri ALOK BURMAN. Director, JOYOTU LAND DEVELOPMENT PRIVATE LIMITED (Private Limited Company), 35/1, Panchenan(ola Lane, P.D.: Behala, P.S., Behala, District, South 24-Parganas, West Bengal, India, PIN - 700034

Indelified by Shri BISWAJIT SARKAR, I Son of Shri Balaram Sarkar, 143, Surya Sen Nagar, P.O. Molijheer, Thana. Dumi Dumi, North 24-Parganas, WEST BENGAL, India, PIN =700074, by caste Hindu, by profession Law Clark

Execution is admitted on 15-03-2018 by Shri SOUMEN MANA Director, USASHI REALSTATES PRIVATE LIMITED (Private Limited Company), 594/1, Dakshindari Roati, "Birna Abasan", First Ploor, Flat No. E2/1, P.O. Sreeohiimi P.S.-Lake Town, District, North 24-Parganas, West Bengal, India, P.N. -700048

Indefilied by Shri BISWAJIT SARKAR ... Son of Shir Balaram Sarkar, 143, Surya Sen Nagar P O Molijheel, Thana Dum-Dum, North 24-Parganas, WEST BENGAL, India, PIN - 700074, by caste Hindu, by profession Law Clerk

Certified that required Registration Fees payable for this document is Rs 50,053/-( β = Rs 50,000/- E = Rs 21/- )H = Rs 28/- (M(b) = Rs 4/- ) and Registration Fees paid by Cash Rs 0/- by online = Rs 50,053/-

Description of Online Payment using Government Receipt Portal System (GRIPS), Finance Department, GovL of WB Online on 15/03/2018 9,33AM with GovL Ref. No. 182017180198602181 on 15-03-2018, Amount Rs. 50 053/., Bank State Bank of India ( SBIN0000001), Ref. No. (K00NDIHB2 on 15-03-2018, Head of Account 0030 08-104-001-16

Major Information of the Deed > 1-1604-01579/2018-18/03/2018:

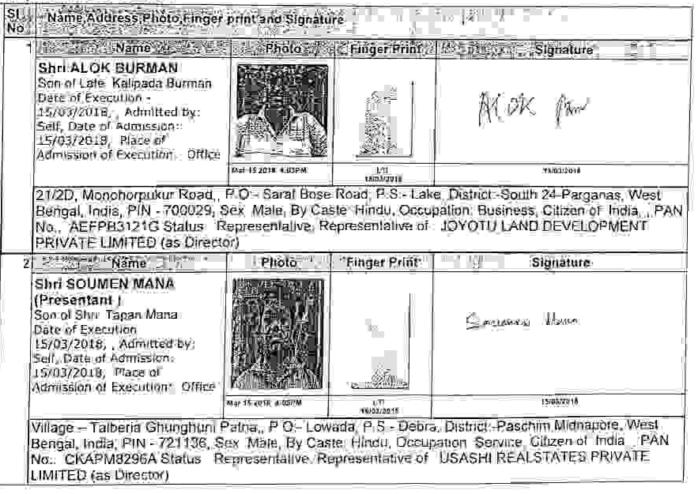
Village - Katakhall., P.O: Fatehpur, P.S: Falta, District: South 24-Parganas, West Bengal, India, PIN - 743503 Sex: Female, By Caste: Hindu, Occupation: House wife, Citizen of India, PAN No.; BFPPB7731C, Status ;Individual, Executed by: Sell, Date of Execution: 15/03/2018 , Admitted by: Self, Date of Admission: 15/03/2018 , Place . Office

Developer Details :

No USASHI REALSTATES PRIVATE LIMITED

594/1, Dakshindari Road, 'Bima Abasan', First Floor, Flat No. E2/1, P.O. Sreebhumi, P.S. Lake Town District North 24 Parganas, West Bengal, India, PIN - 700048, PAN No. (AAFCD0790C, Status, Organization, Executed by: Representative

Representative Details:



Major Information of the Deed - 1:1604-01579/2018-15/03/2018

		RS-668	RS-1070	Commerci al		24 Dec	14		Width of Approach Road, 30 Ft. Adjacent to Metal Road
L	9	RS-670	RS-1009	Commerci al	Baslu	36 Dec	14-		vyjdth of Approach Road: 30 Ft Adjacent to Metal Road:
			TOTAL.			307,9Dec	9/-	1862,17,920 /	
		Gran	d Total:			307,9Dec	9 /-	1862,17,920 /-	

### Land Lord Details :

	35/1, Panchanantola Lane., P.C 700034 PAN No. AABCJ4072 Representative	IENT PRIVATE I Da Behala, P.SB D, Status Organi	ehala, District-Sor	uth 24-Parganas, West Bengal, India, PIN . y. Representative, Executed by:
,	Name should be	Photo II	CEringerprint !	Signature 3
	Shri NANDA GOPAL ADHIKARI Son of Shri Nabadip Adhikari Executed by: Self, Date of Execution: 15/03/2018 , Admitted by: Self, Date of Admission: 15/03/2018 ,Place : Diffice			Norrale grand relative
ш		15/02/2016	1.0	1.27 000
1		1100 A-1101	170.000 ft	11/02/2016
	India, PIN - 700038 Sex; Ma AXHPA5455H, Status :Indivi , Admitted by; Self, Date of	l 2:0:- Behala, P.S ire, By Caste: Hi dual, Executed b Admission: 15/0	senate Distriction of the Control of	ict:-South 24-Pargenas: West Bengal :: Business, Citizen of: India, PAN No. Execution: 15/03/2018
	India, PIN - 700038 Sex; Ma AXHRAS4SSH, Status :Indivi	l 2:0:- Behala, P.S ire, By Caste: Hi dual, Executed b Admission: 15/0	twwwii S:- Behala, Distr ndu, Occupation by: Self, Date of	ict:-South 24-Pargenas: West Bengal :: Business, Citizen of: India, PAN No. Execution: 15/03/2018

Major Information of the Deed -I-1604-01579/2018-15/03/2018

Trans	fer of property for L8	
	From	To. with area (Name-Area)
ť	JOYOTU LAND DEVELOPMENT PRIVATE LIMITED	USASHI REALSTATES PRIVATE LIMITED-6 Dec
Ž	Shri NANDA GOFAL ADHIKARI	USASHI REALSTATES PRIVATE LIMITED 6 Dec
3	Shri HEMANTA NANDI	USASHI REALSTATES PRIVATE LIMITED 6 Dec
4	Smil SIKHA BERA	USASHI REALSTATES PRIVATE LIMITED 8 Dec
Trans	rel of property for L9	
	From	To, with area (Name-Area)
1	JOYOTU LAND DEVELOPMENT PRIVATE LIMITED	USASHI REALSTATES PRIVATE LIMITED-9 Dec
2	Shri NANDA GOPAL ADHIKARI	USASHI REALSTATES PRIVATE LIMITED 9 Dec
3	SHILHEMANTA NANDI	USASHI REALSTATES PRIVATE LIMITED-9 Dec
4	Smi SIKHA BERA	USASHI REALSTATES PRIVATE LIMITED-9 Dec

di.

Note:	1. X-
ŧ.	If the given information are found incorrect, then the lissessment made stands invalid.
Žs:	Query is valid for 30 days (i.e. ±pto 12/04/20 la) for experience (i.e. ±pto 12/04/20 la) for registration
311	Standard Uset charge of Rs 240/ (Ropees Two hundred fourty) only includes all taxes per opcomen upon
G.	e-Payment of Stamp Duty and Registration Fees can be made it Stamp Duty or Registration Fees payable
4	
_	is more than it's book.  Baymani is compulsory II Stamp. Duty payable is more than Rs 10,0000 or Registration Fees payable is.
5	CONTROL SANGERY BY A LONG MOON AND A
	more than 5,000/- or both wie I 2nd May 2017
8_	Web-based e Assessment report is provisional one and subjected to final vertication by the concerned
-	
.7.7	Quoting of PAN of Seller and Buyer is a must when the market value of the property extends to the content of the party concerned trees not have a PAN, he/she has to this mill a declaration in (hecome Tax Act, 1961). (Fille party concerned trees not have a PAN, he/she has to this mill a declaration in
150.1	AT V AND STREET LOWN the Applicant for Issening of this o Assessment of the
8.	Pis 507- [Puppers titly] only will be thanged that the property under transaction situates in Municipality/Municipal Corperation/Notified Area.
	property under inglineation attended to the party of the party of the party under the party of t

Mutation less are also collected if stamp duty and registration less are paid electronically i.e. through GRIPS. II those are not paid through GRIPS then mutation fee are required to be paid at the concerned

AR Solt

The state of the second second

BLLRO office

Note:

9

		J. Na H.
	Shii NANDA GOPAL	USASHI REALSTATES PRIVATE UMITED 11 25 Dec
* In	ADHIKARI	USASHI REALSTATES PRIVATE LIMITED: 11 25 Dec
5	Shir HEMANTA NANOI	WEARTH DEAL STATES PRIVATE LIMITED 11,25 Dec
	Smi Sikha Bera	USASHI REALSTATES PRIVATE LIMITED THE 25 CO.
ransi	eriof property for L3	A (Mama Aras)
I.No		To: with area (Name-Area) USASHI REALSTATES PRIVATE LIMITED 21,875 Dec
	JOYOTU LAND DEVELOPMENT PRIVATE LIMITED	
2	Shri NANDA GOPAL ADHIKARI	USASHI REALSTATES PRIVATE LIMITED 21 875 Dec
3	Sha HEMANTA NANDI	USASHI REALSTATES PRIVATE LIMITED-21 875 Dec
	PARTITION DECAM	USASHLREALSTATES PRIVATE LIMITED-21 875 Dec
reanct	enot property for L4	
	From	To with area (Name-Area)
1	JOYOTU LAND DEVELOPMENT PRIVATE LIMITED	USASHI REALSTATES PRIVATE LIMITED-11-25 Dec
2.	Shri NANDA GOPAL ADHIKARI	USASHI REALSTATES PRIVATE LIMITED-11.25 Dec
3	Shri HEMANTA NANDI	USASHI REALSTATES PRIVATE LIMITED-11.25 Dec
4	Smi SIKHA BERA	USASHI REALSTATES PRIVATE LIMITED 11.25 Dec.
	fer of property for L5	
	From	To, with area (Name-Area)
7	JOYOTU LAND DEVELOPMENT PRIVATE LIMITED	USASHI REALSTATES PRIVATE LIMITED 2.25 Dec
2	Shir NANDA GOPAL ADHIKARI	USASHI REALSTATES PRIVATE LIMITED 2,25 Dec
	SHI HEMANTA NANDI	USASHI REALSTATES FRIVATE LIMITED-2 25 IZed
3	Smi SIKHA BERA	USASHI REALSTATES PRIVATE LIMITED-2 25 Dec
Ą		
	fer of property for L6	To, with area (Name-Area)
SLNo	From	USASHI REALSTATES PRIVATE LIMITED 2/75 Gen
1	JOYOTU LAND DEVELOPMENT PRIVATE LIMITED	×
2	SMINANDA GOPAL ADHIKARI	USASHI REALSTATES PRIVATE LIMITED 2.75 Dec
3	ShiTHEMANTA NANDI	USASHI REALSTATES PRIVATE LIMITED 2.75 Dec
4	SMI SIKELA BERA	USASHI REALSTATES PRIVATE LIMITED 275 Dec
	sfer of property for L7	
	From	To, with area (Name-Area)
	JOYOTU LANO	USASHI REALSTATES PRIVATE LIMITED-8 Dec
ij	DEVELOPMENT PRIVATE LIMITED	
Ž	Shri NANDA GOPAL ADHIKARI	USASHI REALSTATES PRIVATE LIMITED 6 Dec.
3	SHII HEMANTA NANDI	USASHI REALSTATES PRIVATE LIMITED & Dec
-	= SWALK-BEDA	USASHI REALSTATES PRIVATE LIMITED 6 Dec

AS 40/5

Developer Detai	Name & address	Status	Execution Admission Details
USASHI REAL 594/1, Dakahin EZ/1, P.O., Sre Parganas, Wei	STATES PRIVATE LIMITED idad Road, "Bima Abasan", First Floor, Flat No sephrimi, P.S Lake Town, District: North 24- st Gengal, India PIN - 700048 FCD0790C, Status Organization, Executed by	Organization	Executed by Representative

Representative Details:

SI No	Name & Address	Representative of
1	Shri ALOK BURMAN Son of Late Kalipada Burman21/2D, Monohorpukur Road, P.O Sarat Bose Road, P.S. Lake, District: South 24-Parganas, West Bengal, India, PIN - 700029 Sex Male, By Caste Hindu, Occupation Business, Citizen of India, PAN No., AEFPB3121G	JOYOTU LAND DEVELOPMENT PRIVATE LIMITED (as Director)
2	Shri SCUMEN MANA Son of Shri Tapan ManaVillage - Talberia Ghunghum Patha, P.O. Lowada, P.S. Dehra, District Paschim Midnapore, West Bengal, India, PIN - 721138 Sex: Male, By Caster Hindu, Occupation, Service, Citizen of India, PAN No. CKAPM8296A	USASHI REALSTATES PRIVATE LIMITED (as Director)

### identifier Details :

	Name & address
Sex Male By Caste Hindu Occupation	P.S. Duin Dum, Ostrict North 24-Parganas, Weat Bengal India, PIN -700074 or Law Clark, Citizen of India Identifier Of Shri NANDA GOPAL ADHIKARI, Sh Shri ALOK BURMAN, Shn SOUMEN MANA
REMANUA INANIOH SIMUSIMHA BERM	SHIPESIN BUNDANG SHIP SOUNG HUNDARD
HEMANIA NANDI, SMI SIKHA BERA	N N

	eerone rouseneerones 1 4	<del>_</del>			
	fer of property for L1				
SING	From	To, with area (Name-Area)			
fi.	JOYOTU LAND DEVELOPMENT PRIVATE LIMITED	USASHI REALET ATES: PRIVATE LIMITED: 6:6 Dec			
2	SIII NANDA GOPAL ADHIKARI	USASHI REALSTATES PRIVATE LIMITED-20 Dec			
3:	Shi HEMANTA NANDI	DSASHI REALSTATES PRIVATE LIMITED 8.5 Dec			
4	Smi SIKHA BERA	USASHI REALSTATES RRIVATE LIMITED 6.11 Dec			
Trans	er of property for L2				
SI.No	From	To, with area (Name-Area)			
1	JOYOTU LAND DEVELOPMENT PRIVATE LIMITED	USASHI REALSTATES PRIVATE LIMITED-11.25 Dec			

AS- 3.015:

Quiery No. 1604-0-0004 (2803 of 2018

L6	RS-860	RS-297	al Commerci	Shall	11 Dec	7/-		Width of Approach Road 30 Ft. Adjacent to Matel Road,
L/7	RS-667	RS-378	Commerci al	Basili	24 Dec		10477 122-4-	Witth of Approach Road 30 Ft., Adjacent to Metal Road,
L8	RS-658	RS-1070	ट्रिलामानाक श	Basttı	24 Dec	1/=		Width of Approach Road 30 Ft Adjacent to Metal Road
Ľ9	RS-670	RS-1009	Commerci al	Baslu	36 Dec	17-	-m / -	Width of Approach Read 30 Ft., Adjacent to Metal Road,
_		TOTAL:			307.9Dec	9.7-	1862,17,920 /-	
	Grand	Total r			307.9Dec	9./-	1862,17,920/-	

Land Lord Details :

SI No	A MILES OF SALES AND	Status	Execution Admission Details:
Ħ	JOYOTU LAND DEVELOPMENT PRIVATE LIMITED  35/1, Penchanantola Lang, P O - Behala, P S - Behala, District: South 24-Parganas, West Bengal, India PIN - 700034 PAN No - AABC 4072D Status (Organization, Executed by Representative	Organization	Executed by Representative
2	Shri NANDA GOPAL ADRIKARI Son of Shri Nabadip Adhikari71/1 Sahapur Main Read P.O Behala P.S., Behala District South 24 Parganas, West Bangai India PIN 708038 Sex Male By Caste Hindu, Occopation Business, Critzen of India PAN No. AXHI A5455H, Status Individual, Executed by Self. To be Admitted by Self.	ladivitieil	Executed by Sell To be Admitted by Sell
3	Shin HEMANTA NANDI Son of Late Bhuday Nandi35/1, Panchananiata Lans, P.O. Bettala P.S., Beliala District South 24/Parganas, Wast Bengal India, PIN - 700038. Sex Main, By Caste Hindu, Occupation, Business, Cilizen of India, PAN No. AF JPN2343F Status Individual, Executed By Self To be Admitted by: Self	(milividual	Executed by Self To be Admitted by Self
4	Smt SIKHA BERA Daugther of Late Bechuram BeraVillage Katakhari, P.O Fatehpur, P.SFalla, District South 24 Pargahas, West Bengal India, PIN: 743503 Sex Female, By Caste, Ellindu, Occupation, Flouse wife, Citizen of India, PAN No. BEPPB7731C, Status Individual, Executed by, Sell To be Admitted by, Sell	(hidividual	Executed by Sell



## Government of West Bengal Directorate of Registration & Stamp Revenue

## e-Assessment Slip.

Query No / Year	1604-0000412803/2018	Office where deed will be registered		
	13/03/2018 11:47:54 AM	D.S.R IV SOUTH 24-PARGANAS, District. South 24 -Parganes		
	Kalipada Charan 1171, Purba Sinthee Road Thana BENGAL, PIN - 700030, Mabile No.	Dum Dum, District North 24 Pargenes WEST DE 1263617, Status Advocate		
Transaction		Additional Transaction		
[01] Dale, Development agreement	Agreement or Construction	[4305] Other than Immovable Property, Declaration [No of Declaration 2] [4311] Other than Immovable Property, Receipt [Rs : 50,00,000/-]		
Set Forth value 14	The state of the s	Market Value		
Rs 9/-		Rs 18,62 17,920/-		
Total Stamp Duty Payable	(SD)	Total Registration Fee Payable		
Rs 75,021/ (Article:48(g))		Rs 50,0534 (Article 5, E, B, M(b), H)		
Mutation Fee Payable	Expected date of Presentation of Deed	Amount of Stamp Duty to be Paid by Non Judicial Stamp		
		Rs /100/-		
Remarks:				


### Land Details :

District South 24 Parganas, P.S. Bishnupur, Gram Panchayat, AMGACHHIA, Mouza, Amgachhia

Sch No	Plot Number	Khatian	-Land Proposed	Use	Area of Land	SelForth Value (in Rs.)		Other Details
L†	RS-659	RS 442		Comme/ cisi	26.4 Dec	707	it 59.66720/-	Width of Approach Read 30 Ft. Adjacent to Mixal Read
12	RS-665	RS-1071	Commerci al	Commer clai	45 (Sec	#{-		Width of Approacti Road 30 Ft., Adjacent to Metal Road
I.J.	RS-665	RS-1071	Commerci al	Shall	87 5 Dec	17.	5,29,20.000/-	Width of Approach Road 30 Ft Adjacent to Meral Road
Į,ai	RS 664	RS-295	Commund. al	Commer cial	45 Dec	1/-	2,72 16,000/-	Width of Approach Road 30 Ft., Adjacent to Metal Road,
P\$	RS-560	RS-797	Commerci al	Bastu	9 Deu	17/-	54,43,200/-	Wildli of Approach Road: 30 Ft Adjacent to Matel Road

AS TOUS

Owney too Tupe Digum report of Felia.







বিল প্রা তেরা

ARNOS62546:

[APRODE | STATE | PRODUCT | PRODU

आयकर विभाग INCOMETAX DEPÁRIMENT SHIKA BERD

भारत सरकार GOVE OF INDIA

BECHURAM BERA

16/07/1967

BFPPB7731C

Charles Gall

i de la companya de

for ell copy




temante Name



আধার – সাধারণ মানুষের অধিকার

Nonda gapar alling



8241 5290 2991

1047

(≥0



Nanda gopin Dliny





JOYOTU LAND BEVEL OPMENT PVT. LTB.



## ভারত সরকার

## Government of India

जानकामृहद मा कि / Encomment No ... 1058/25002/16747

To Souther Make (Store 1931)

3:O. Tappin Menii FALBERIA GHUNGHUNI PATNA Taibeiya Ghunghuri Patna Luwata, Faschin Medilopu Mesi Beligal 721130

NEDECEMBER TO A SERVICE CONTROL OF THE SERVICE OF T

KL388234918F1

B5223491



আপ্ৰাঞ্জ

HIST YOUR

No.:

5800 3264 4634

– সাধারণ মানুষের অধিকার 🕡

ভারত সরকার Government of India

> *शिलाका*॥ Source Thros.

Tamar Taran Mana

১০০০ 3264 গ্রেক ্রিক্রির মাধ্যমে – সাধারণ মানুষের অধিকার মাধ্যমে

V



п



Parma Pascour Medinipur

Howada West Bengal,


721138

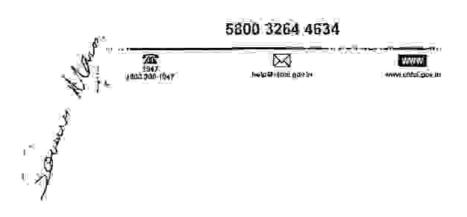
#### (921)

- ज्याचान मितिहासत प्रमान, मार्गादिकाप्रत प्रमान नस्।
- भाविष्ठस्यव श्रमान अनलारेन श्रमानीकवन बावा नाल ক্রন

#### INFORMATION

- Address is proof of identity, not of citizenship.
- To establish identity, authenticate online.





পশ্চিম সেধনিশ্য পশ্চিম বৰ





USASHI REALSTATES PUT. LTD.
M.D.L.S.
Director

## Govt. of West Bengal Directorate of Registration & Stamp Revenue e-Challan

GRN:

19-201718-019660215-1

Payment Mode

Online Payment

GRN Date: 15/03/2018 09:33:06

Bank:

State Bank of India

BRN "

**IKOONDIHB2** 

BRN Date: 15/03/2018 09:33:38

DEPOSITOR'S DETAILS

Name: KALIPADA CHARAN

Contact No

Mobile No.

+91 9831263617

1 No.: 16040000412803/2/2018

County No./Coopy Year)

E-mail:

kpcharanadv@gmall.com

Address:

1171 Purba Sinthee Road KOLK

Applicant Name

Mr Kalipada Charag

Office Name:

Office Address:

Status of Depositor

Purpose of payment / Remarks:

lopment Agreement or Construction agreement

## PAYMENT DETAILS

SI. No.	Identification	Head of A/C Description	Head of A/C	Amount[ ₹]
9	150400004 (2003/2/2019)	Property Registerion Starms duty	0030-02-103-003-02	14921
2	6040000412603722016	Property Registration Registration	er from pur less used	50053

Tota

124974

In Words

:Rypries Challeach Twenty Four Thousand Ivine Hundred Seventy Four day.

## TEN FINGER PRINT

					19mil 30 30 30 30 30 30 30 30 30 30 30 30 30
+	Little	Ring	Middle	FANE	Thumb
			Left Hand		
ACK Paner				6	0
MON Brus	Thumb	Fore	Middle	Ring	Little
116.			Right Hand	1	
An 🚛 🔭	Little	Ring	Middle	Fore	Thumb
	Left Hand				
lone				0	
$\alpha = \alpha$	Thumb	Fore	Middle	Ring	Little
News good also	/	-	Right Hand		
J	Š				
	Little	Ring	Middle	Fore	Timmb
	Left Hand				
Hemente much					
	Thumb	Fore	Middle	Ring	Little
			Right Hand		

## TEN FINGER PRINT

	0				
	Little	Ring	Middle	Fore	Thumb
			Left Hand		
Centa T					
Due i nezado	Thumb	Fore	Middle	Ring	Little
150 M 170 M		<b>-</b>	Right Hand		
VS S.R	Little		Microre	Fore	Thumb
	Left Hand				
Source Mana,					
Source Mons	Thumb	Fore	Middle	Ring	Little
Secures Millians	Right Hand				
	Little	Ring	Middle Left Hand	Fore	Thumb
	Thumb	Fore	Middle	Ring	Little
			Right Hand		
			STATE OF THE STATE OF		

Paymentoff Stamp Dory and the first transport of the second state of the second state

Certified that required Stamp Duty payable for this document is Rs. 75.021/- and Stamp Duty paid by Stamp Rs. 100/-, by online = Rs.74.921/-

Description of Stamp 1. Stamp Type Impressed, Senatino 83695, Amount, Rs 100/-, Date of Purchase: 02/02/2018, Vendor name, Sournitra

Description of Online Payment using Government Receipt Portal System (GRIPS), Finance Department, Govt. of WB Description of Online Payment using Government Receipt Portal System (GRIPS), Finance Department, Govt. of WB Description of 15/03/2018 9:33AM with Govt Ref. No. 192017180196602161 on 15-03-2018, Amount Rs. 74,9211-, Bank Online on 15/03/2018 9:33AM with Govt Ref. No. (KGONDIHB2 on 15-03-2018, Head of Account 0030-02-103-003-02

me Luber

Pradipta Kishore Guha
DISTRICT SUB-REGISTRAR

OFFICE OF THE D.S.R. - IV SOUTH 24PARGANAS

South 24-Parganas, West Bengal

Major Information of the Deed :- 1-1604-01579/2018-15/03/2018

Certificate of Registration under section 60 and Rule 69.

Registered in Book - I

Volume number 1604-2018, Page from 72155 to 72228

being No 160401579 for the year 2018.





Luly

Digitally signed by PRADIPTA KISHORE GUHA
Date: 2018 04.26 15 54 43 +05 30
Reason: Digital Signing of Deed

(Pradipta Kishore Guha) 26/04/2018 15:52:54
DISTRICT SUB-REGISTRAR
OFFICE OF THE D.S.R. - IV SOUTH 24-PARGANAS
West Bengal.



(This document is digitally signed.)

## 0 2 FEB 2018

ក្នុង 🖫

Sl. No.	Date
Name:	40.0
Add	
AMA	(39)

Kalipata Chanani Adr. Sealdah count.

> SOUNTES Element



Identified By-Bristraduit Sarkur Last edeak

5,5 m Balasian Sonkan 143 Busya Sen Nagan

P.C. Motickeel

Pro-Dum Dum

Kel - 74

